
TRANSBAY TRANSIT CENTER SIGNAGE/WAYFINDING GRAPHICS





CONTENTS

- 01 Concepts
- 02 Sign Types
- 03 **Scenarios**
- 04 Information/Interface
- 05 iContent







01 CONCEPTS

Strategies 01: Progressive Disclosure



Progressive disclosure is the technique of exposing complex information in a logical sequence as needed to users.

It's a wayfinding design technique that maintains a user's attention by reducing clutter, confusion, and cognitive workload.


Strategies 02 : Icon Based Message



"Icon-based" wayfinding system usable by all people, to the greatest extent possible, without the need for extra verbal explanations.

01 **CONCEPT**

Look & Feel




TOP

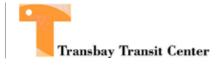


- Mostly Static
- Internally Illuminated

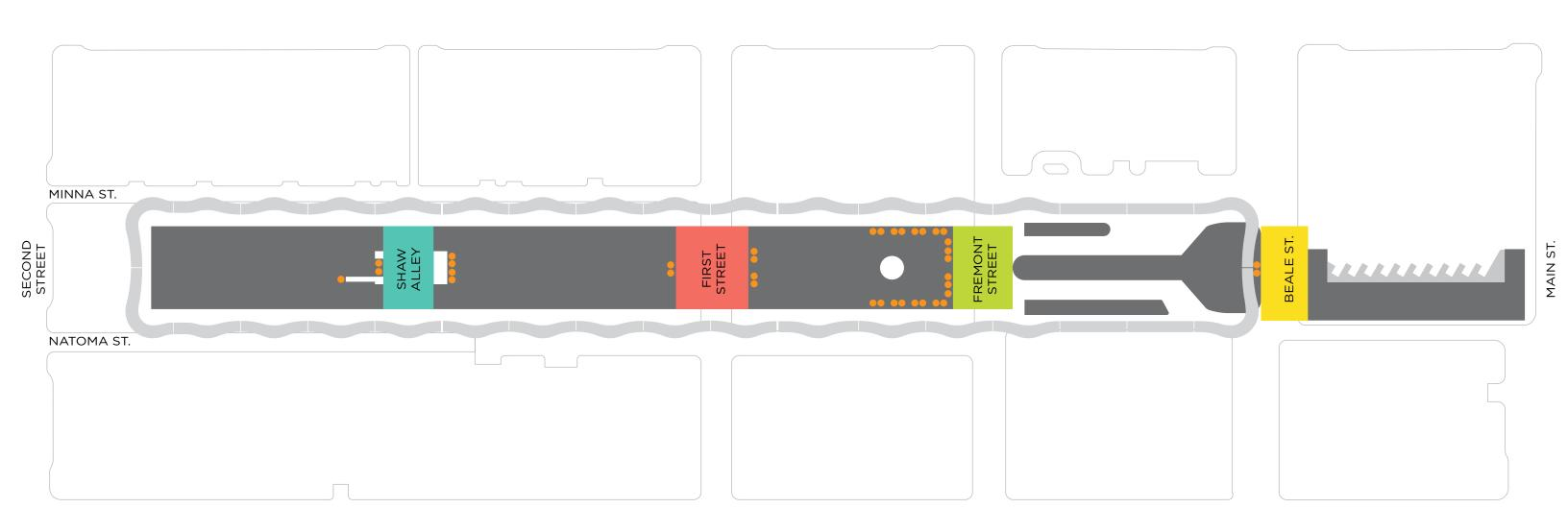
BOTTOM




- Floor Mounted
- Data / Power Supply
- Servicing Access

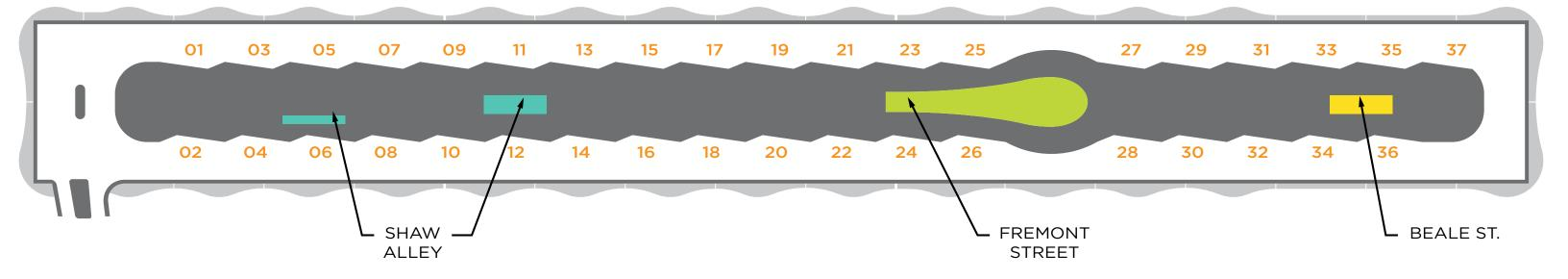


Ground Floor

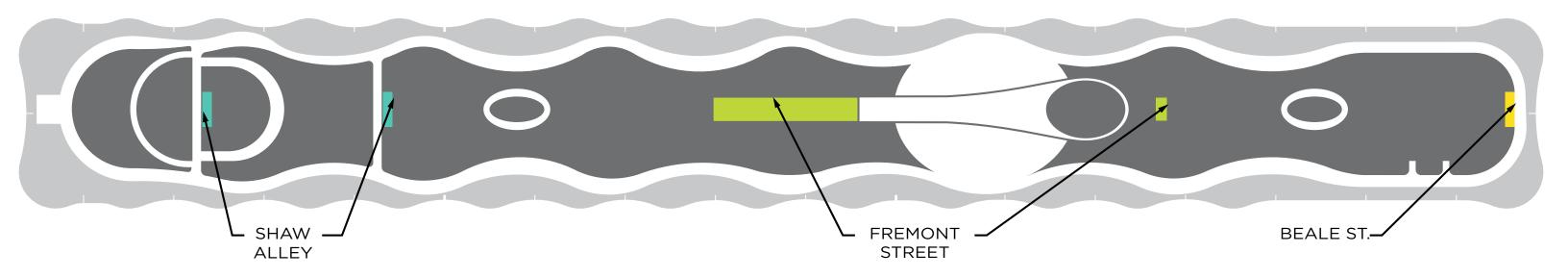


CITY GRID

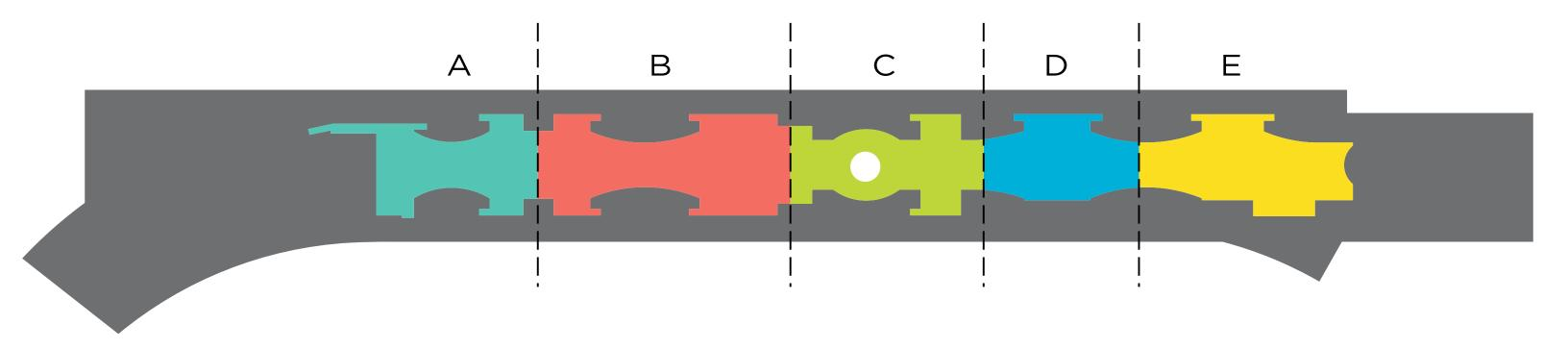




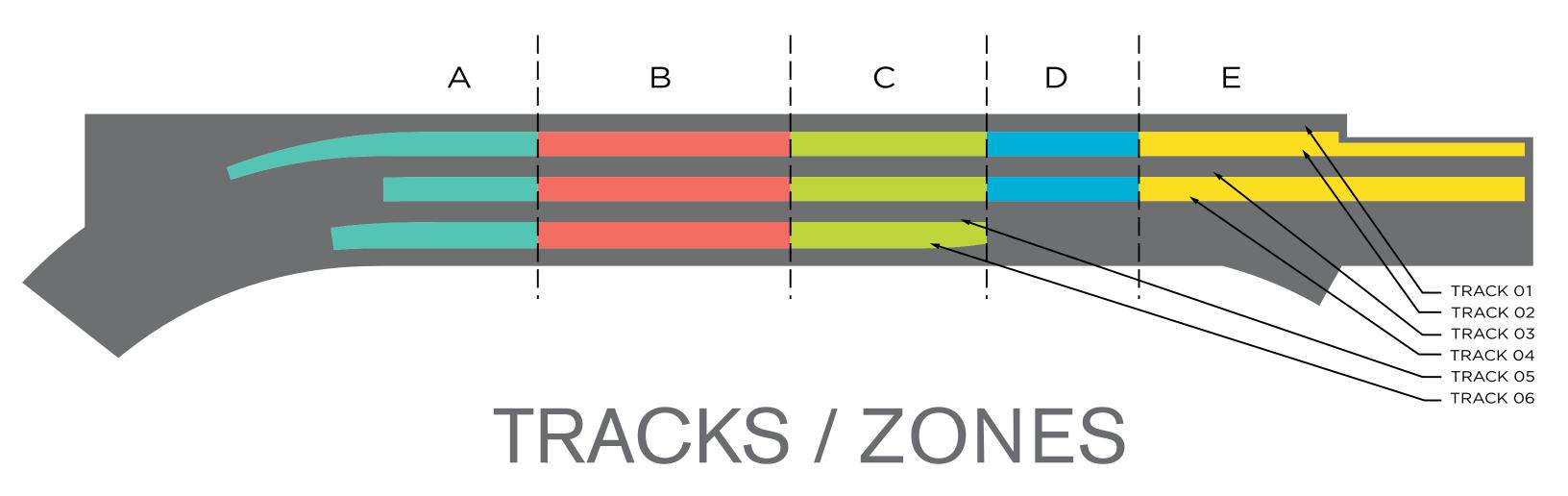
GATES



NARRATIVE



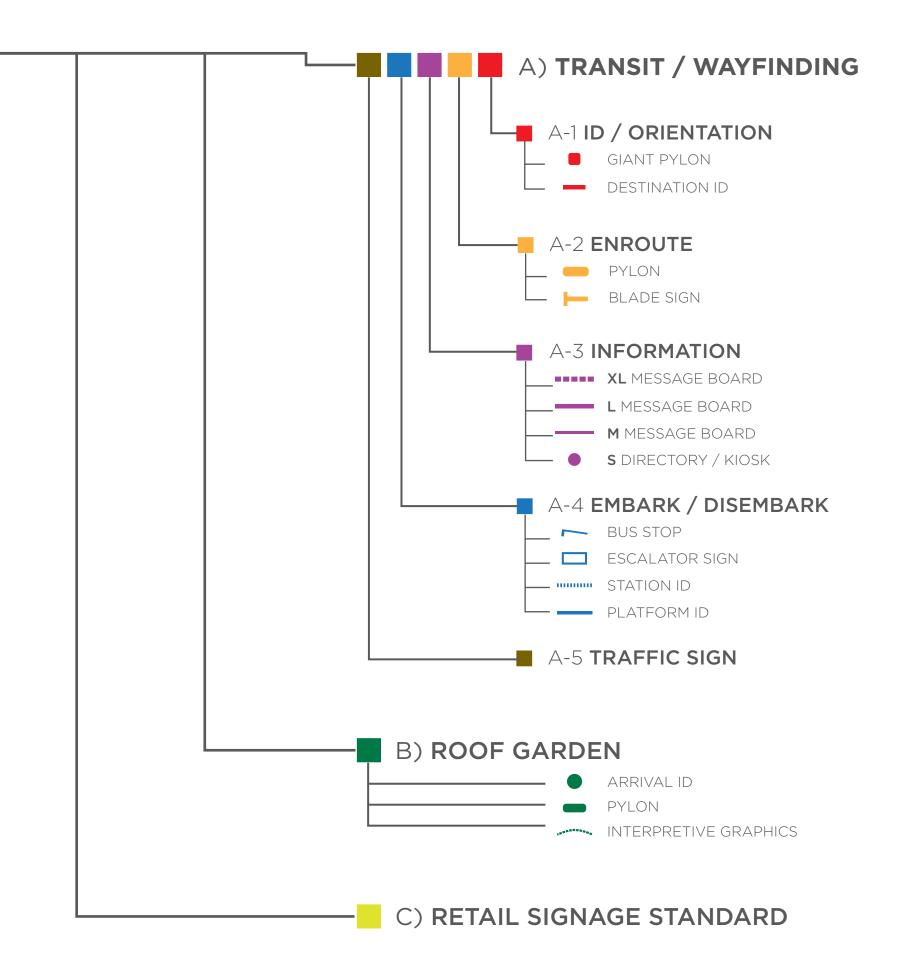
BOARDING ZONES





02 SIGN TYPES



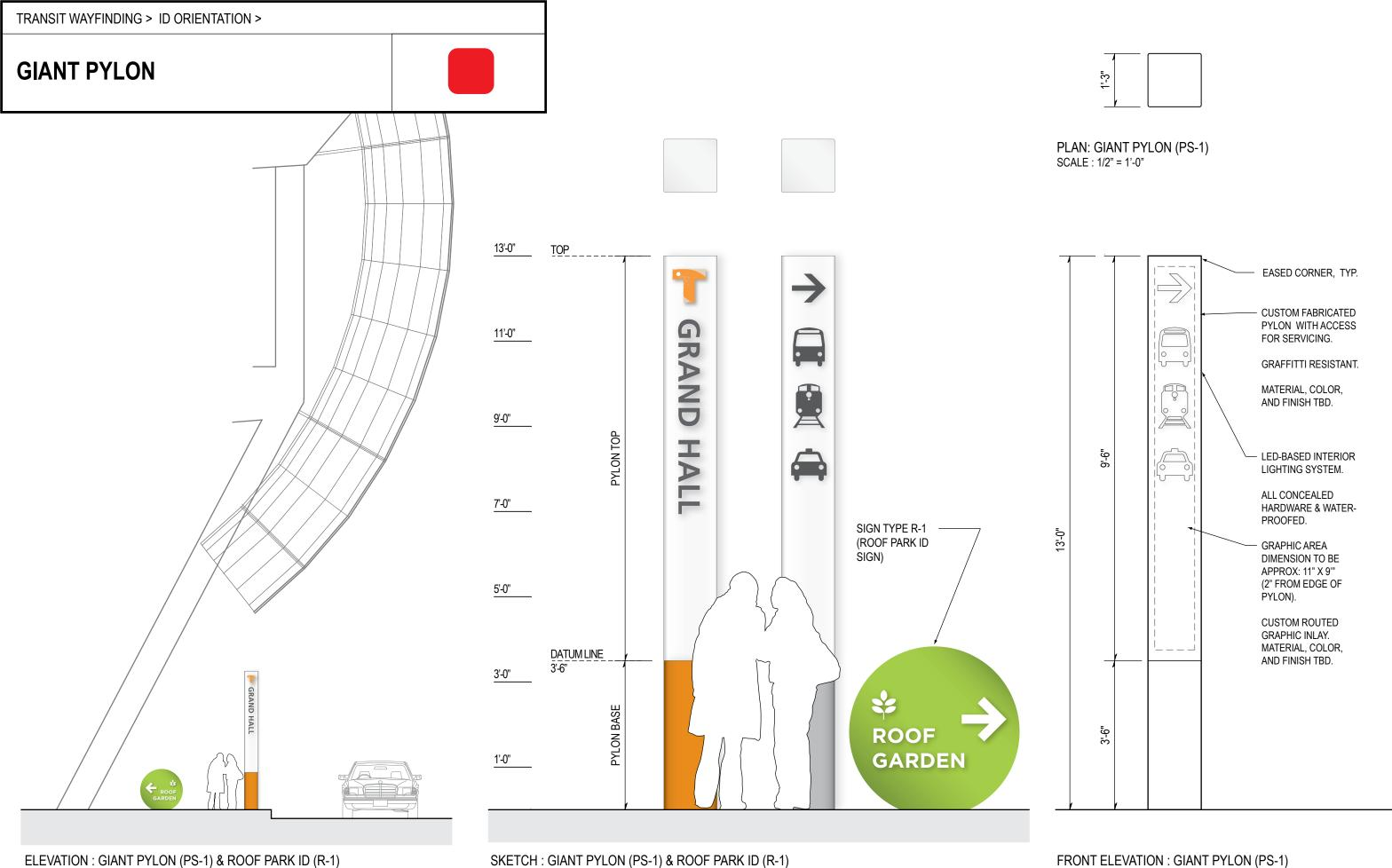




GARDEN



ID / ORIENTATION



ELEVATION : GIANT PYLON (PS-1) & ROOF PARK ID (R-1) SCALE : 1/8" = 1'-0"

SCALE: 1/2" = 1'-0"



TRANSIT WAYFINDING > ID ORIENTATION >	
DESTINATION ID	

TRANSBAY TRANSIT CENTER

TRANSBAY TRANSIT CENTER

FRUTIGER BOLD

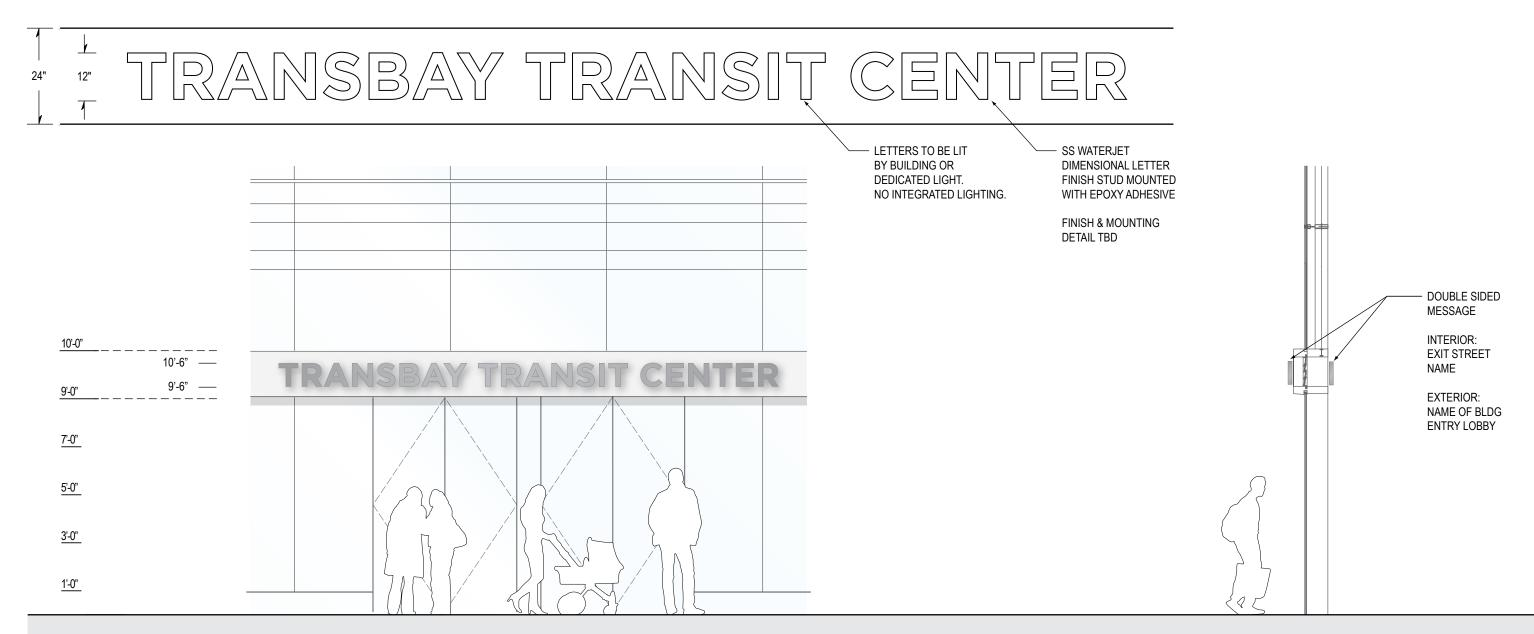
TRANSBAY TRANSIT CENTER

HELVETICA BOLD


TIMES NEW ROMAN BOLD

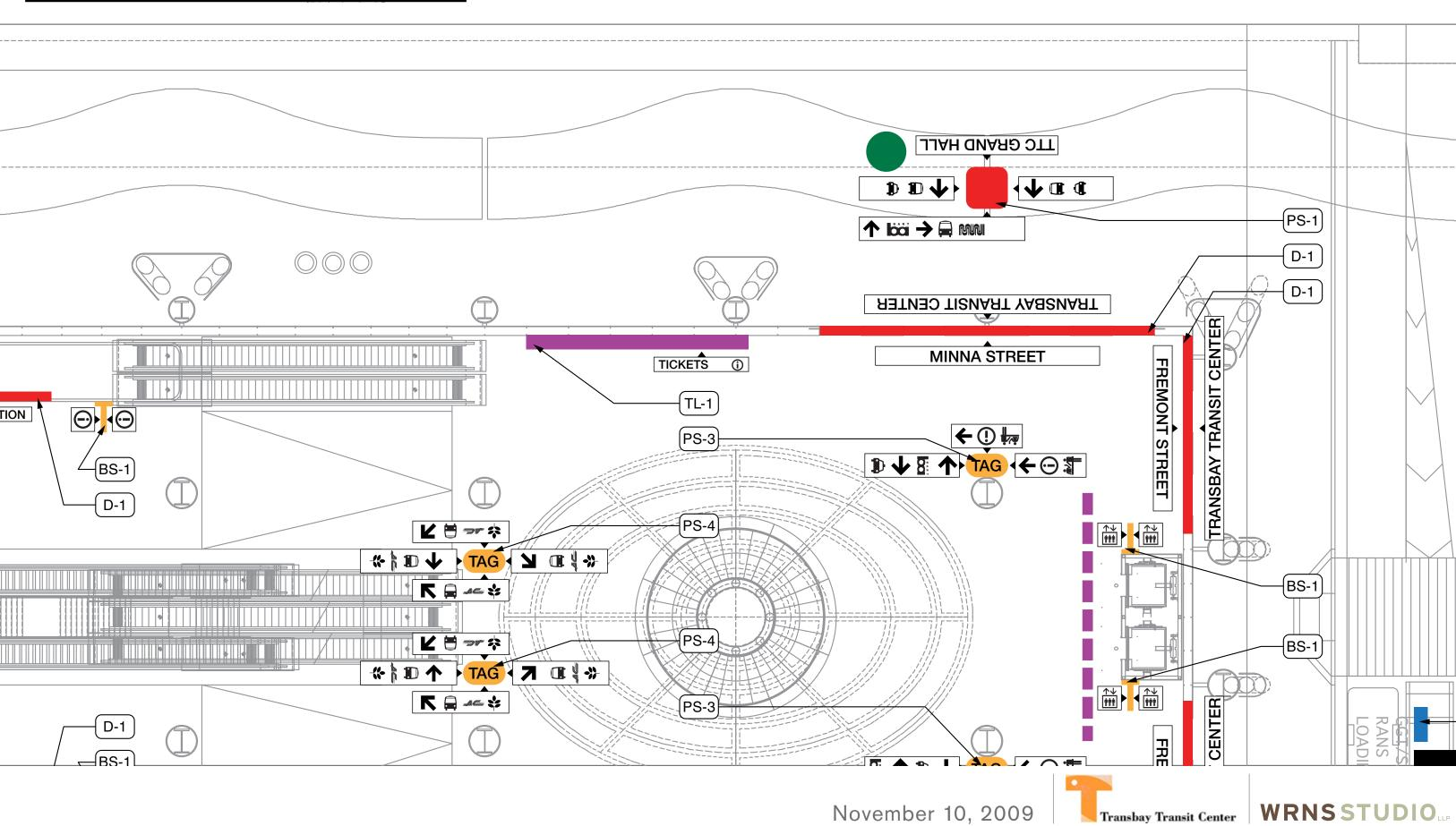
TRANSBAY TRANSIT CENTER

FRONT ELEVATION: DESTINATION ID (D-1)










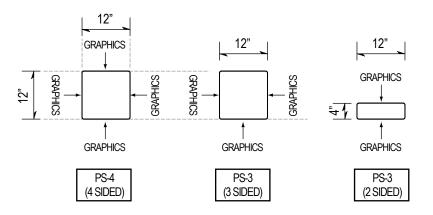
A-2



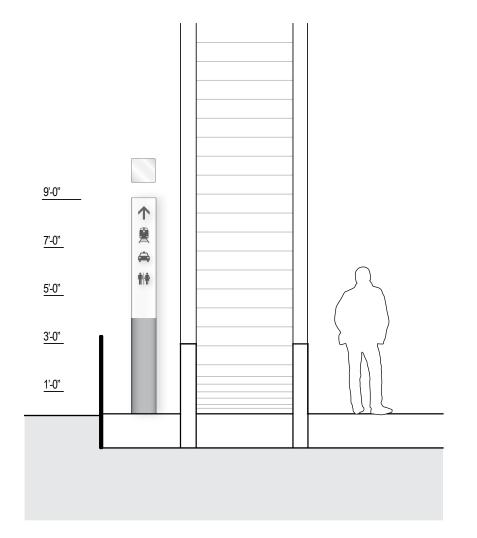
TRANSIT WAYFINDING > EN ROUTE >	
PYLON	



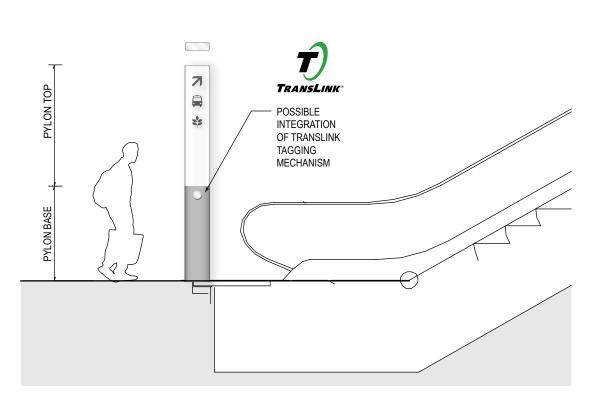
AXONOMETRIC VIEW: PYLON (PS2, PS3, PS4) SCALE: NTS



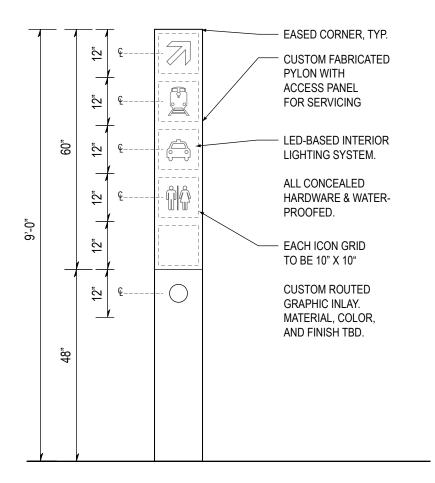
PLAN: PYLON (PS2, PS3, PS4) SCALE: 1/2" = 1'-0"



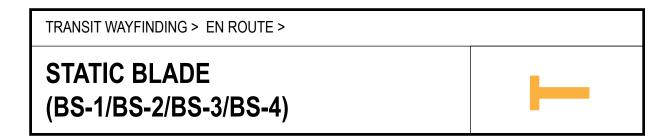
SKETCH: PYLON (PS2, PS3, PS4) SCALE: 1/4" = 1'-0"

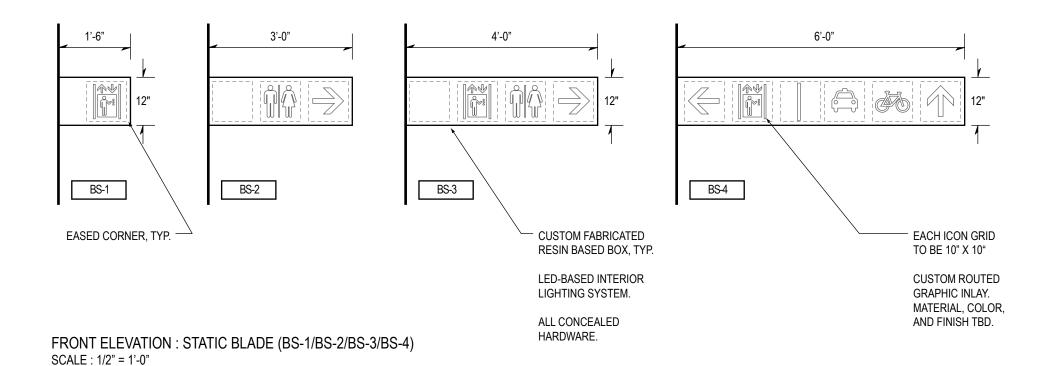


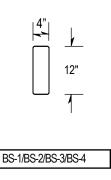
SKETCH: PYLON (PS2, PS3, PS4) SCALE: 1/4" = 1'-0"



FRONT ELEVATION: PYLON (PS2, PS3, PS4) SCALE: 1/2" = 1'-0"

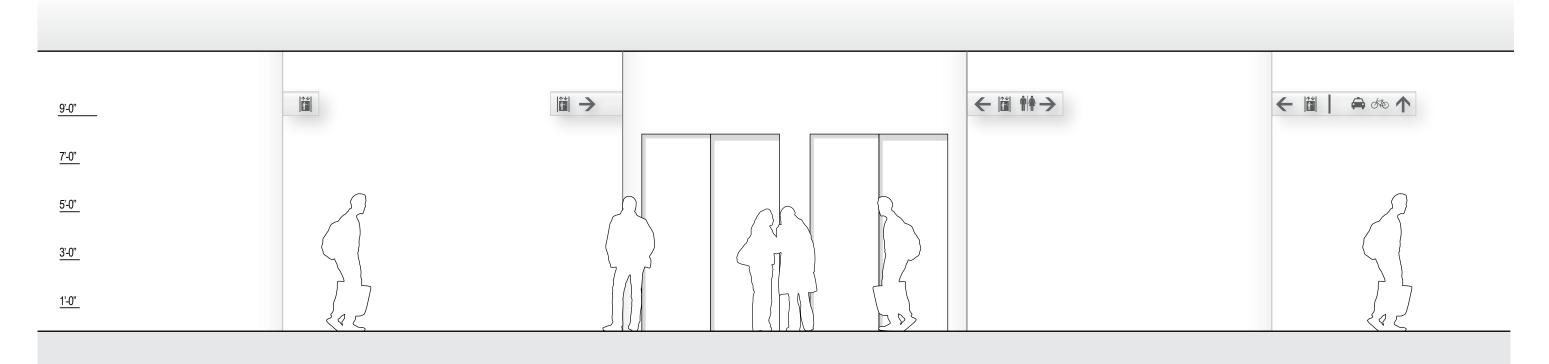






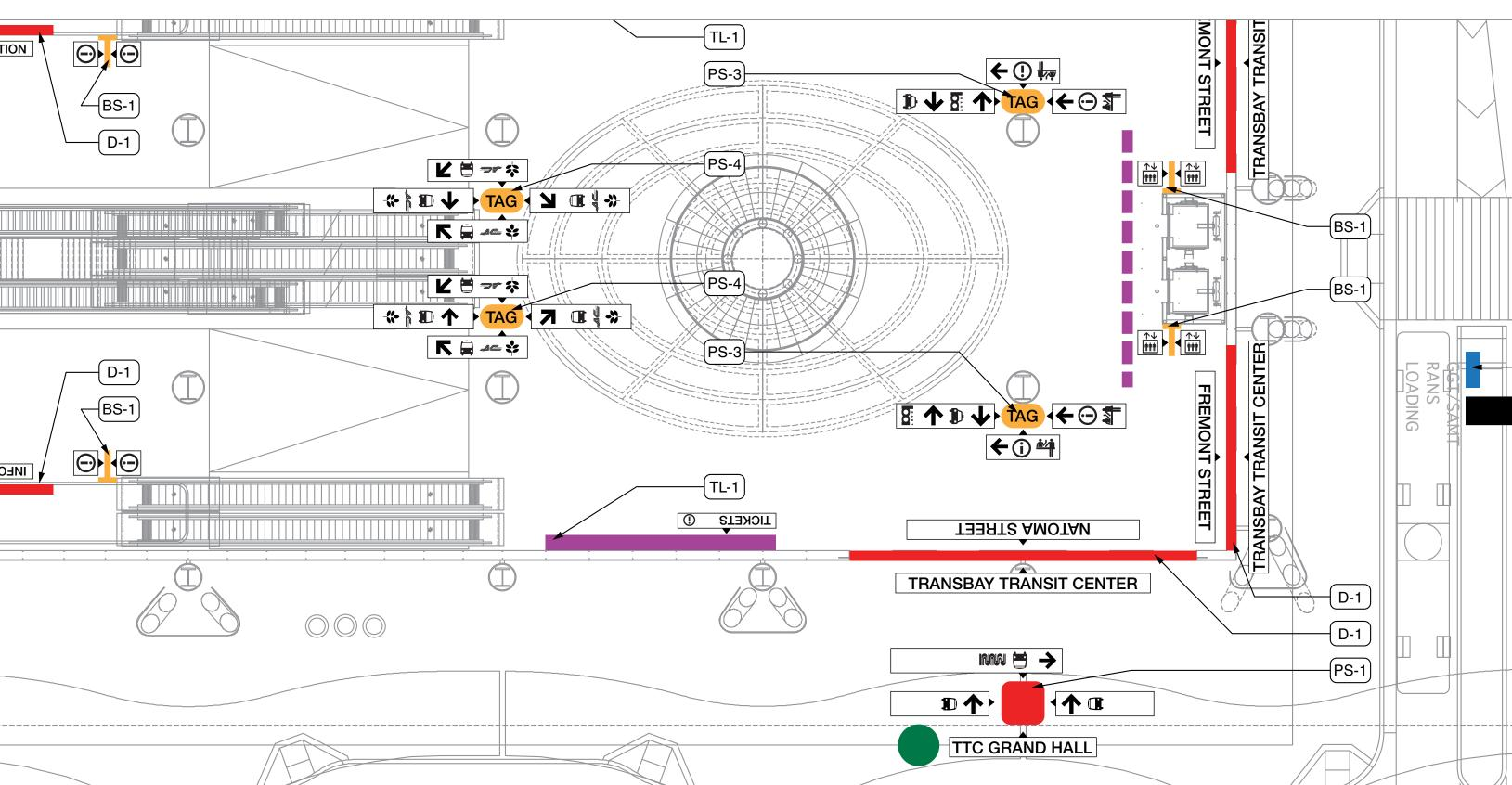
SIDE ELEVATION: STATIC BLADE (BS-1/BS-2/BS-3/BS-4)

SCALE: 1/2" = 1'-0"



SKETCH: STATIC BLADE (BS-1/BS-2/BS-3/BS-4/BS-5) SCALE: 1/4" = 1'-0"

TRANSIT WAYFINDING > EN ROUTE >		TRANSIT WAYFINDING > EN ROUTE >	
STATIC BLADE (BS-1/BS-2/BS-3/BS-4)	-	PYLON	

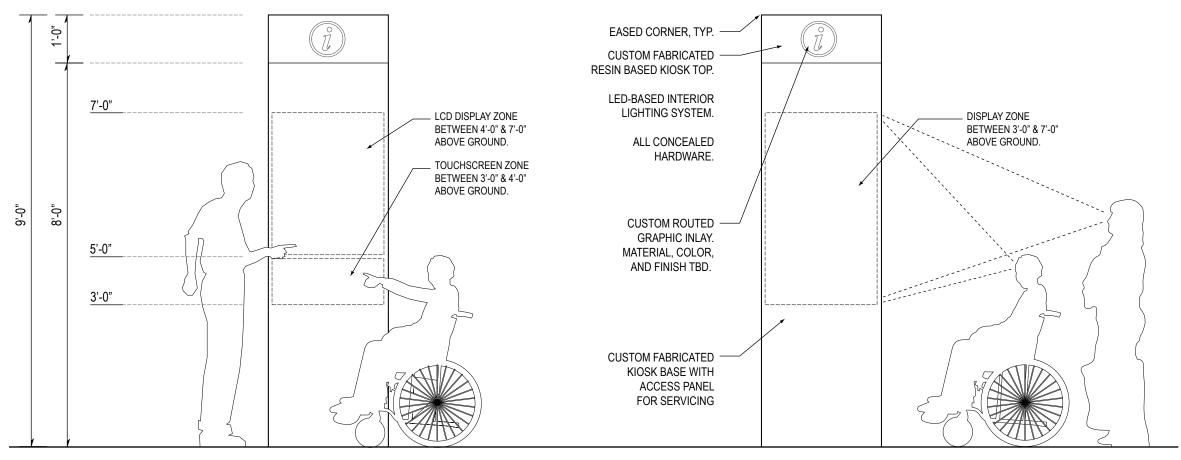


A-3

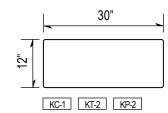
INFORMATION



TRANSIT WAYFINDING > INFORMATION > **INFORMATION KIOSK** (KT-1/ KT-2/ KC-1/ KP-1/ KP-2)



30" KT-1 KP-1





PLAN: INFORMATION KIOSK (KT-1/ KT-2/ KC-1/ KP-1/ KP-2)

SCALE: 1/2" = 1'-0"

FRONT ELEVATION: INFORMATION KIOSK (KT-1/ KT-2/ KC-1/ KP-1/ KP-2)

SCALE: 1/2" = 1'-0"







KT-1 SINGLE SIDED TOUCH SCREEN

KIOSK TYPES

KT-2 DOUBLE SIDED TOUCH SCREEN

LCD DISPLAY
NO TOUCH SCREEN KP-2 DOUBLE SIDED LCD DISPLAY
NO TOUCH SCREEN

KP-1 SINGLE SIDED

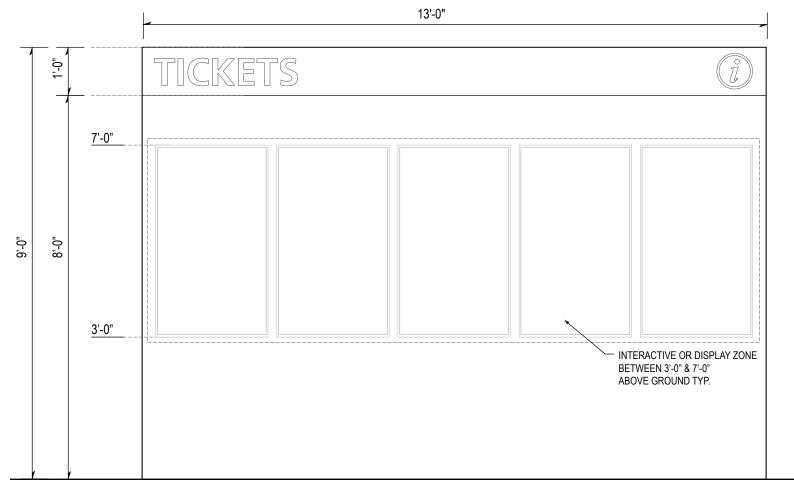
TOUCH SCREEN ONE SIDE LCD

KC-1 ONE SIDE



TRANSIT WAYFINDING > INFORMATION >

TICKETS / INFORMATION KIOSK
(TL-1 / TS-1)



7'-0"

3'-0"

INTERACTIVE OR DISPLAY ZONE
BETWEEN 3'-0" & 7'-0"
ABOVE GROUND TYP.

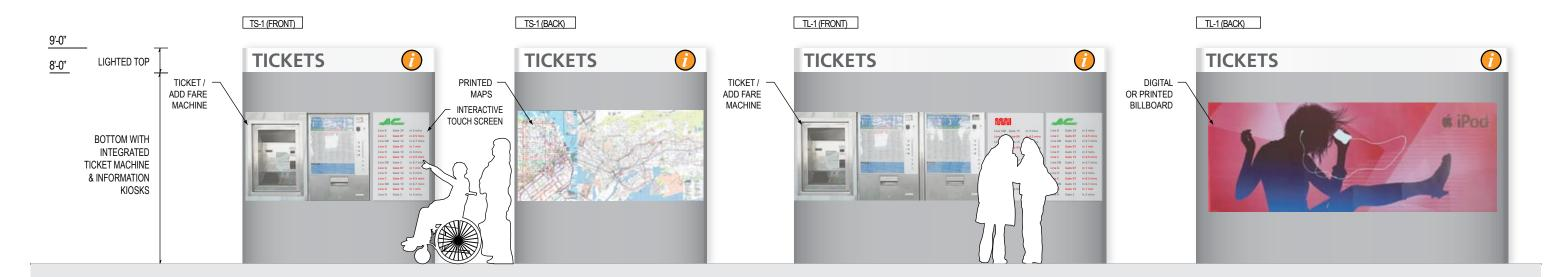
TICKETS

8'-0"

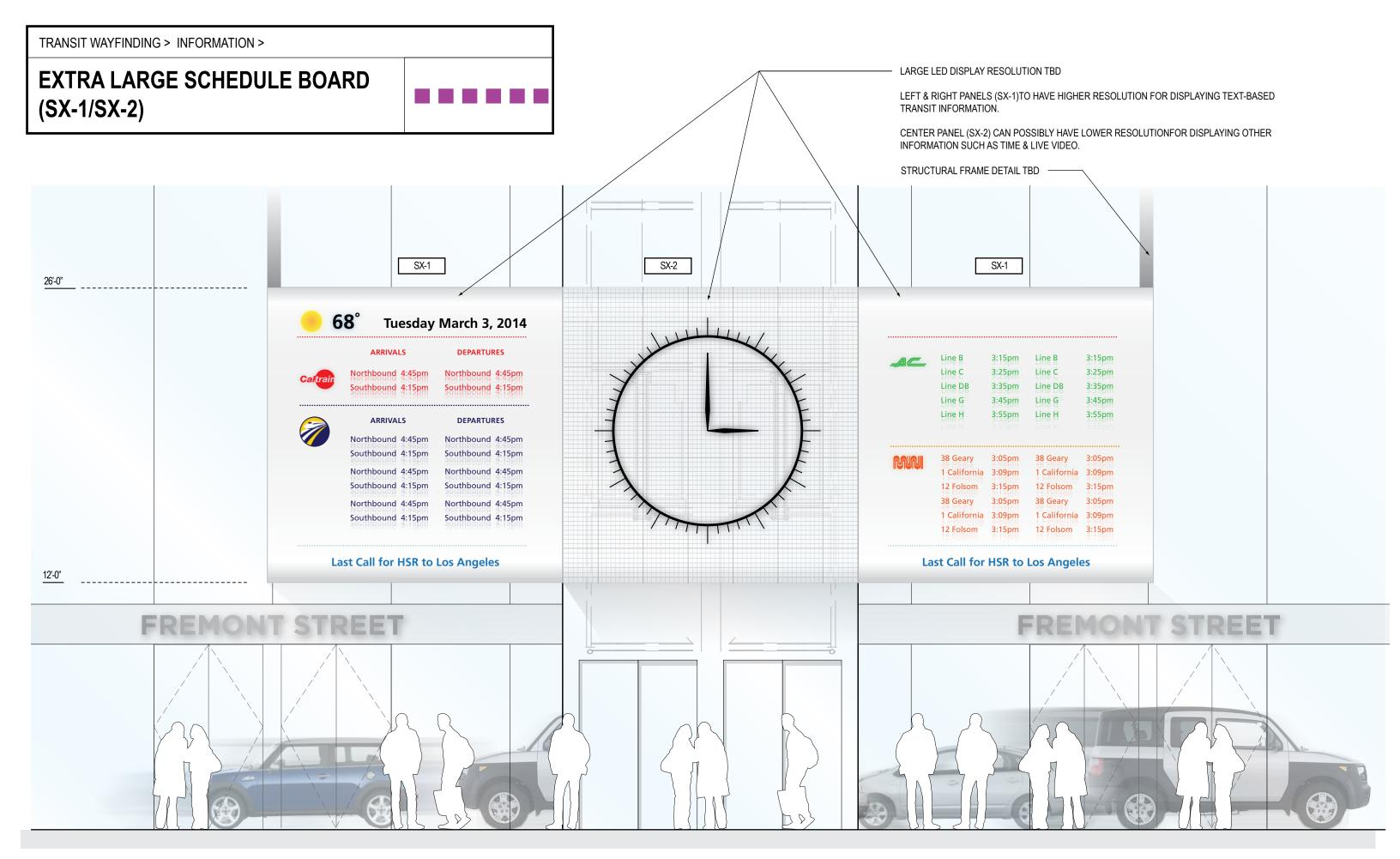
FRONT ELEVATION : LARGE TICKET / INFORMATION KIOSK (TL-1) SCALE : 1/2" = 1'-0"

FRONT ELEVATION: SMALL TICKET / INFORMATION KIOSK (TS-1) SCALE: 1/2" = 1'-0"

1,-0,



SKETCH: TICKET / INFORMATION KIOSK (TL-1/ TS-1)

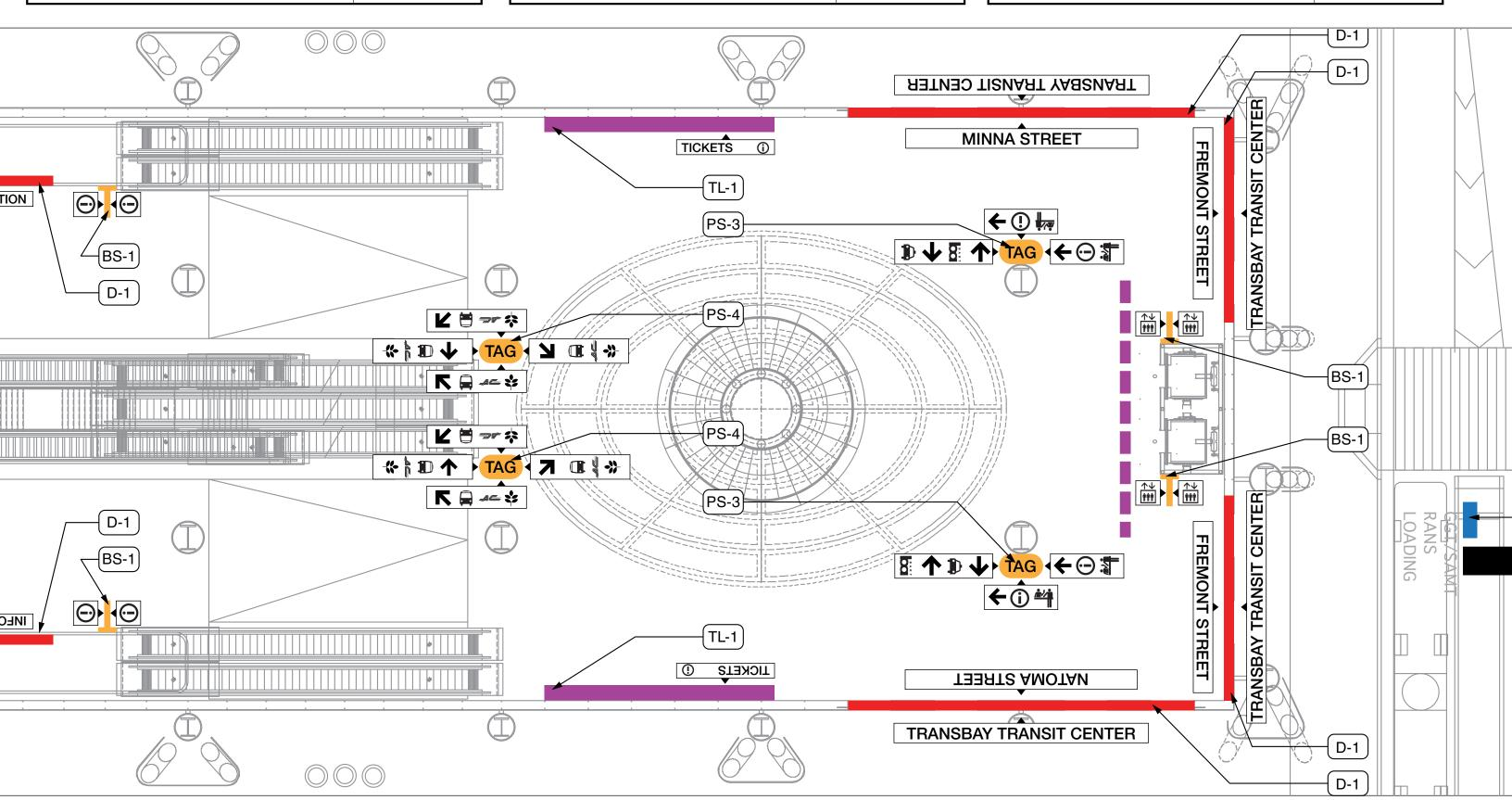


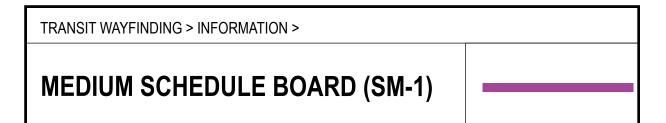
SKETCH: EXTRA LARGE SCHEDULE BOARD (SX-1/SX-2)


TRANSIT WAYFINDING > INFORMATION >	
INFORMATION KIOSK (KT-1/ KT-2/ KC-1/ KP-1/ KP-2)	

TRANSIT WAYFINDING > INFORMATION >	
TICKETS / INFORMATION KIOSK (TL-1 / TS-1)	

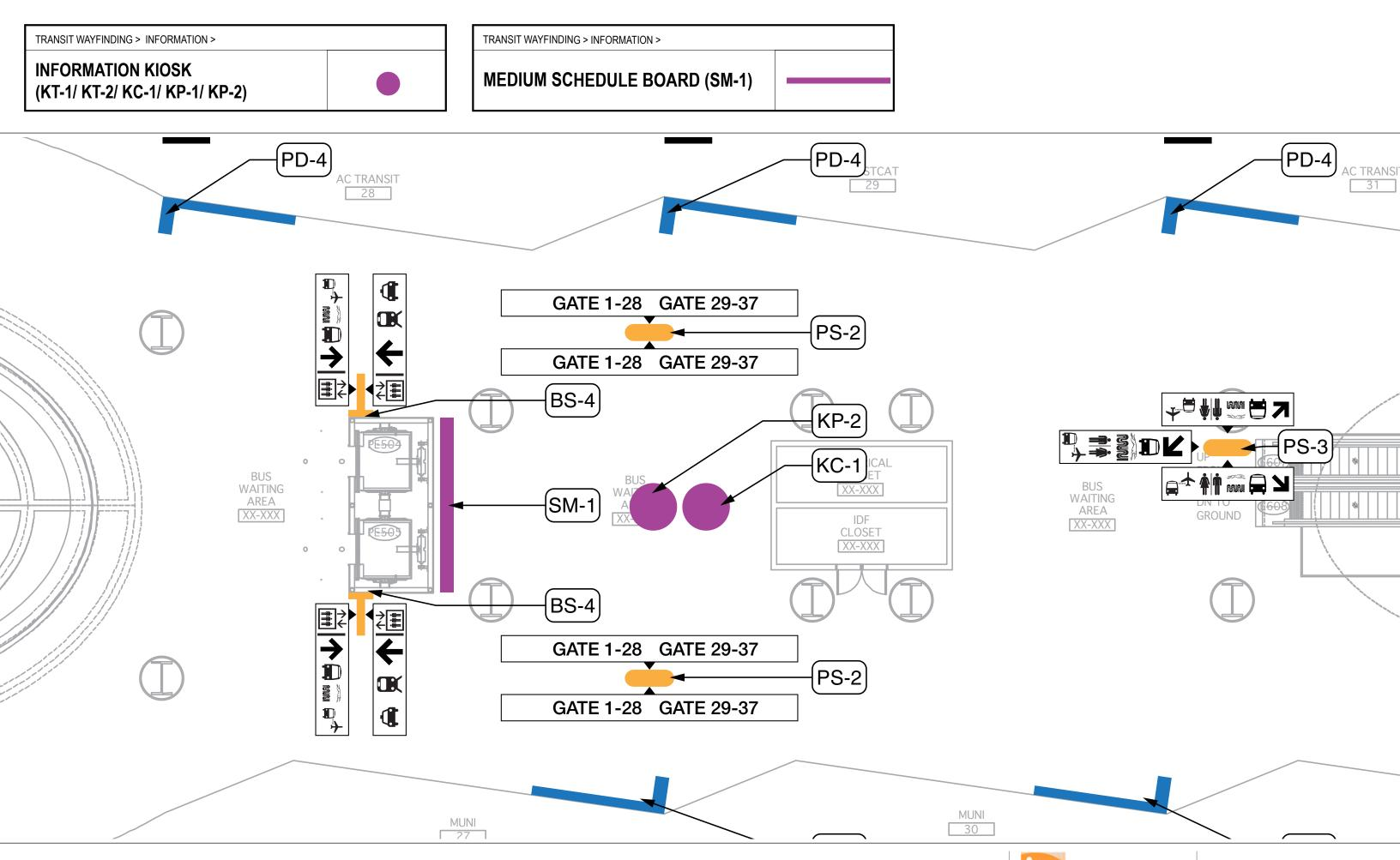
EXTRA LARGE SCHEDULE BOARD (SX-1/SX-2)





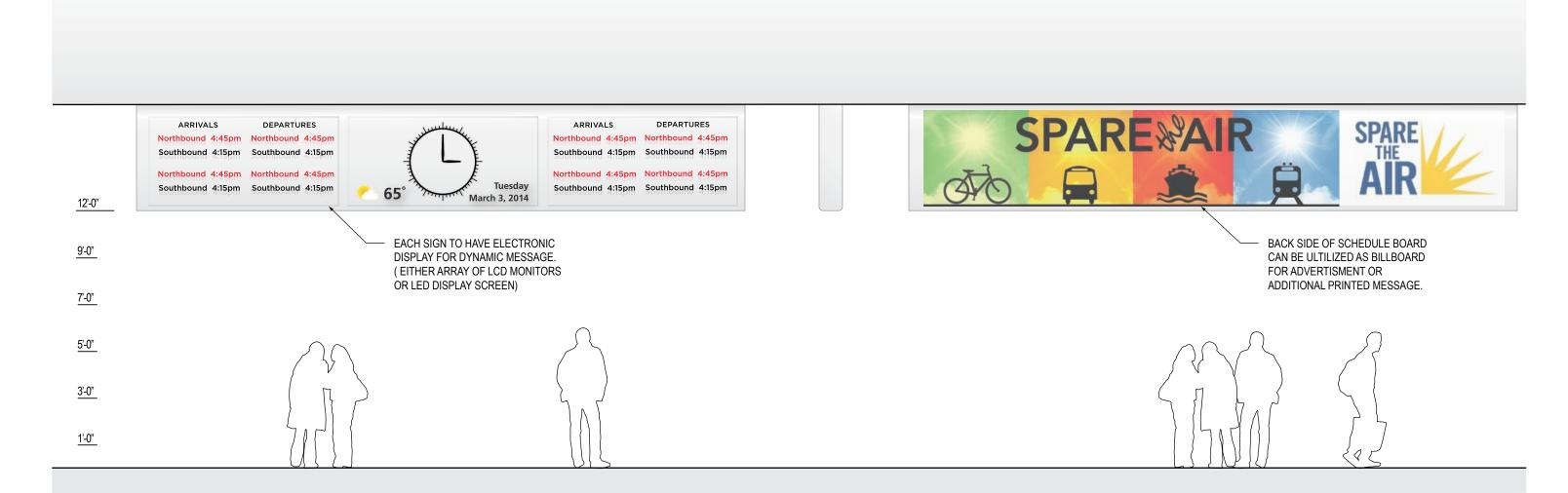


SKETCH: MEDIUM SCHEDULE BOARD (SM-1) SCALE: 1/4" = 1'-0"



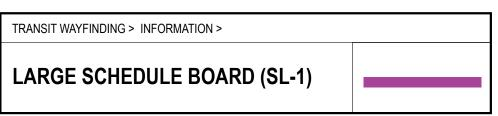
TRANSIT WAYFINDING > INFORMATION >

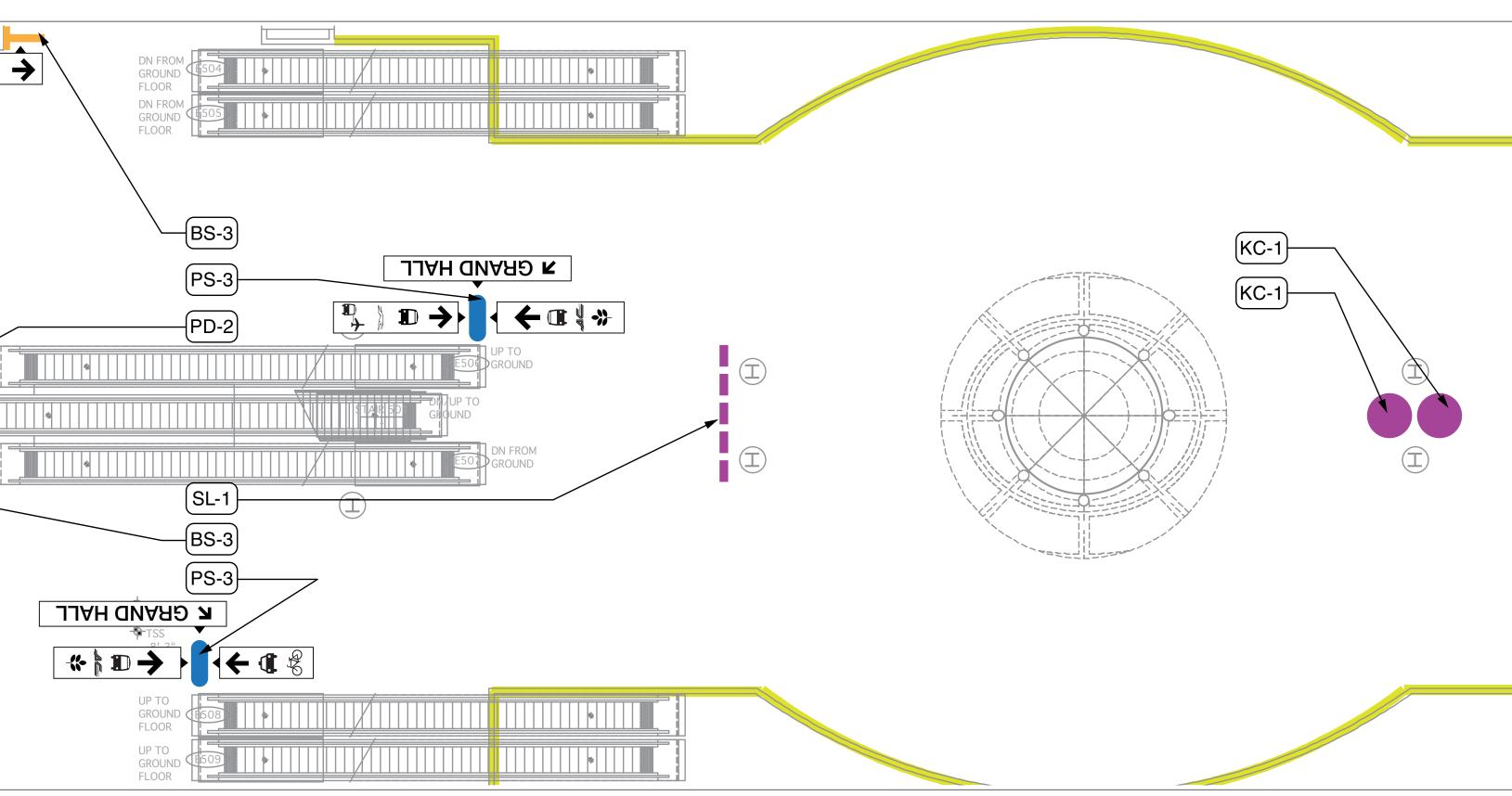
LARGE SCHEDULE BOARD (SL-1)



SKETCH: LARGE SCHEDULE BOARD (SL-1)

TRANSIT WAYFINDING > INFORMATION >	
INFORMATION KIOSK (KT-1/ KT-2/ KC-1/ KP-1/ KP-2)	





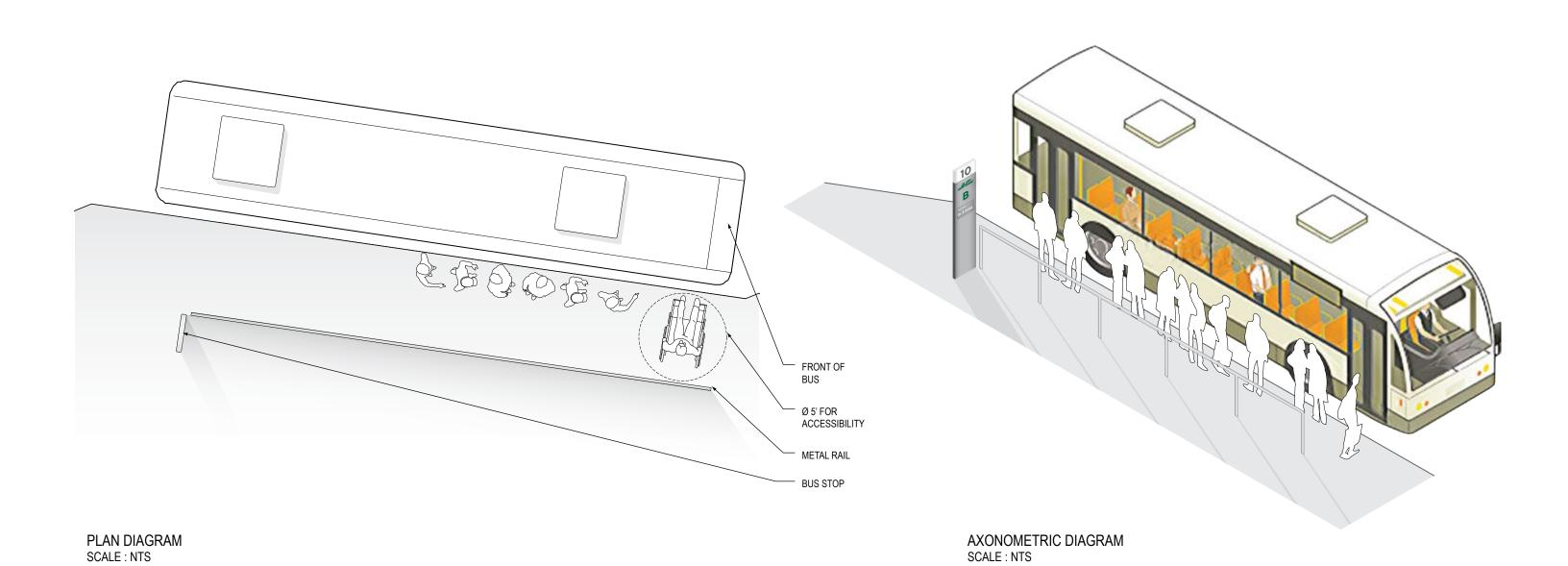
A-4

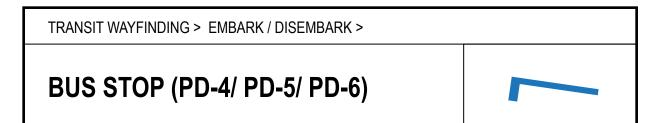
EMBARK/ DISEMBARK



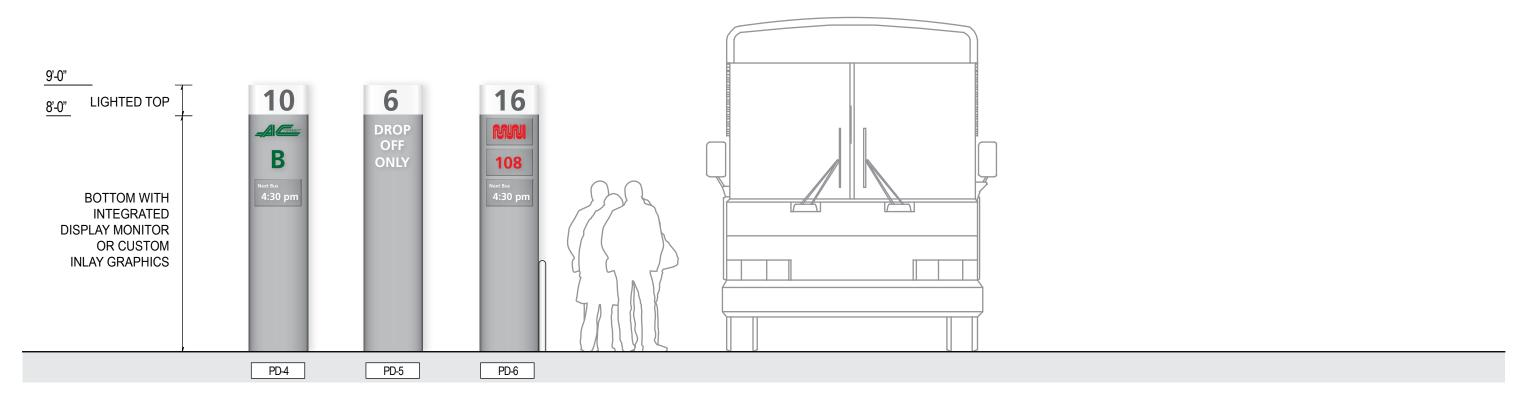
TRANSIT WAYFINDING > EMBARK / DISEMBARK >

BUS STOP (PD-4/ PD-5/ PD-6)



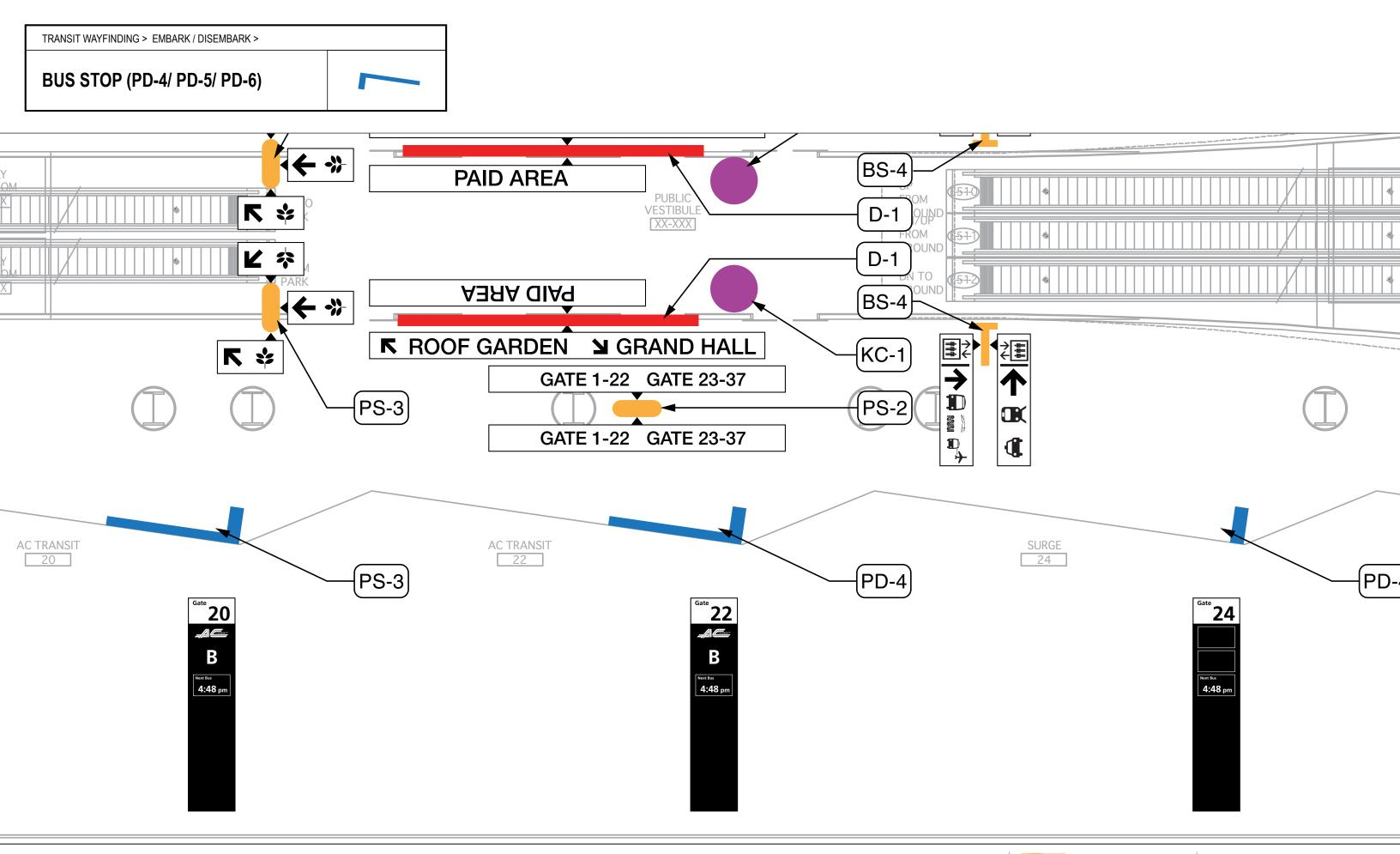


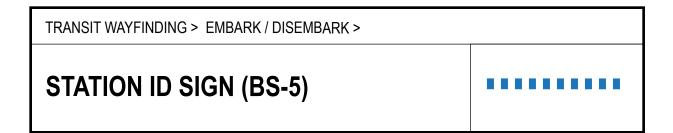


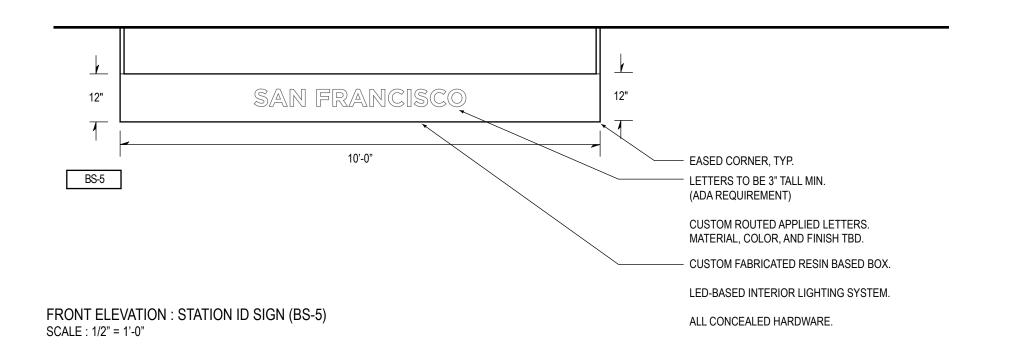


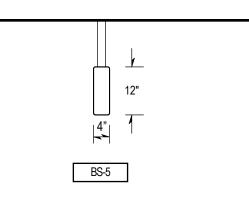
SKETCH: BUS STOP (PD-4 / PD-5 / PD-6) SCALE : 1/4" = 1'-0"












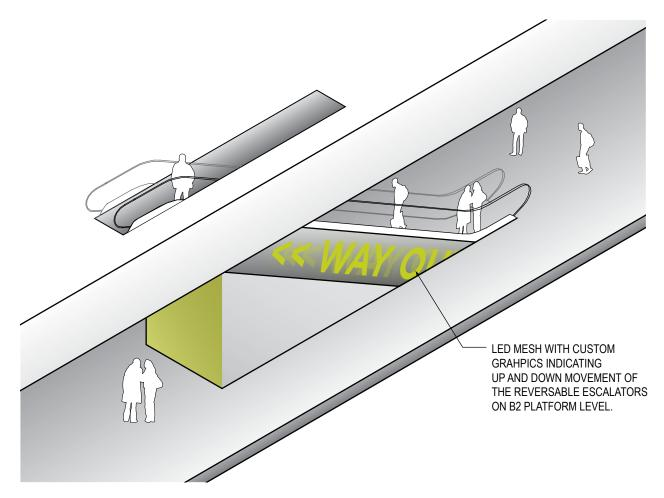
SIDE ELEVATION: STATION ID SIGN (BS-5)

SCALE: 1/2" = 1'-0"

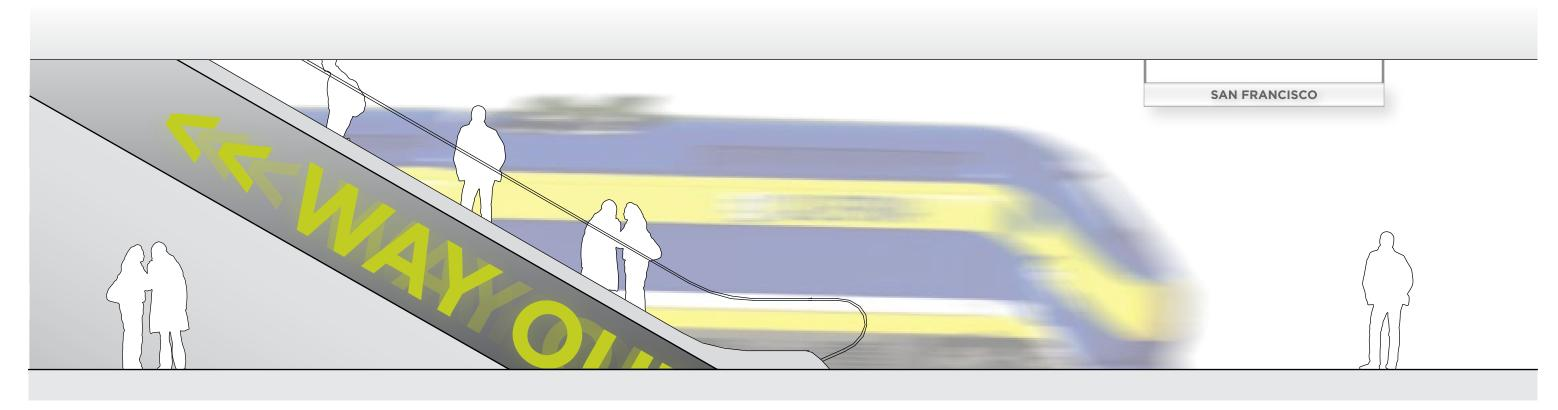


SKETCH: STATION ID SIGN (BS-5) SCALE: 1/4" = 1'-0"

TRANSIT WAYFINDING > EMBARK / DISEMBARK >	
ESCALATOR SIGN (SE-1)	

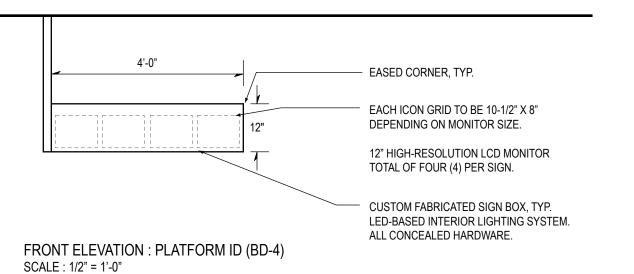


AXONOMETRIC SKETCH: ESCALATOR SIGN (SE-1) SCALE: NTS



SKETCH: ESCALATOR SIGN (SE-1) SCALE: 1/4" = 1'-0"

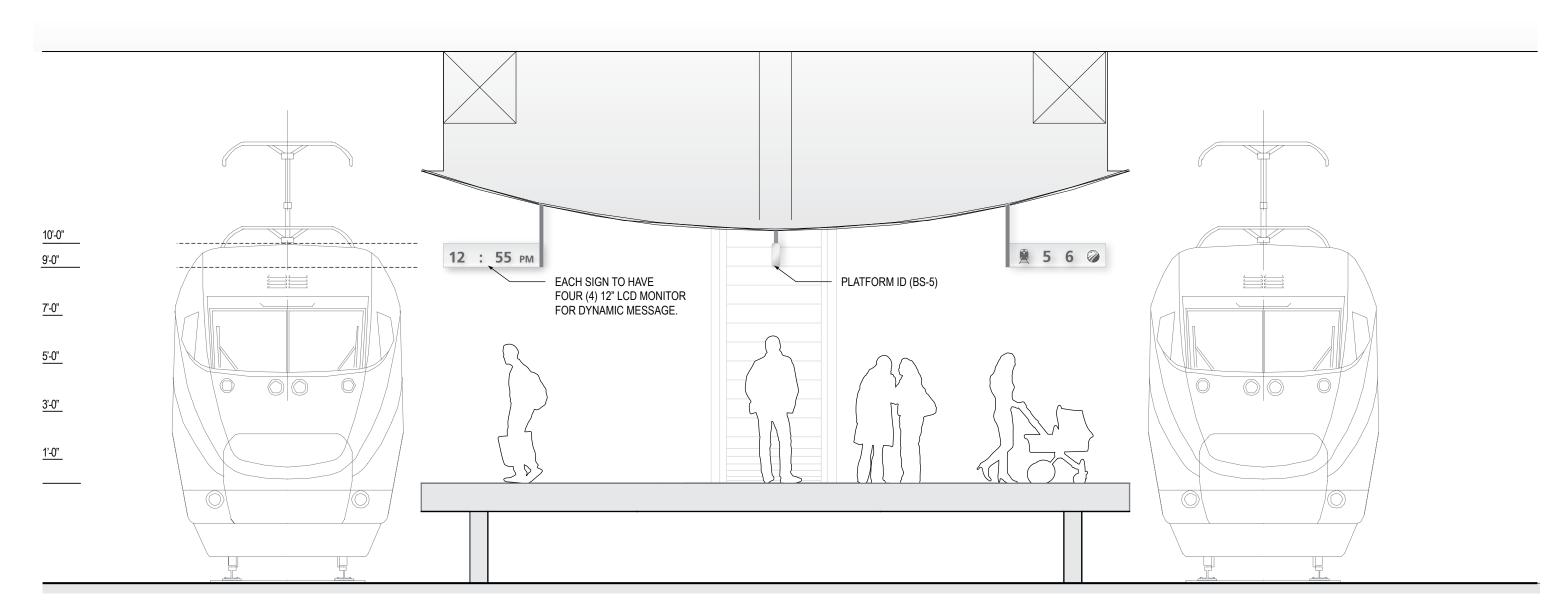
TRANSIT WAYFINDING > EMBARK / DISEMBARK >	
PLATFORM ID (BD-4)	



STRUCTURAL SUPPORT. TO CEILING 12" 4"

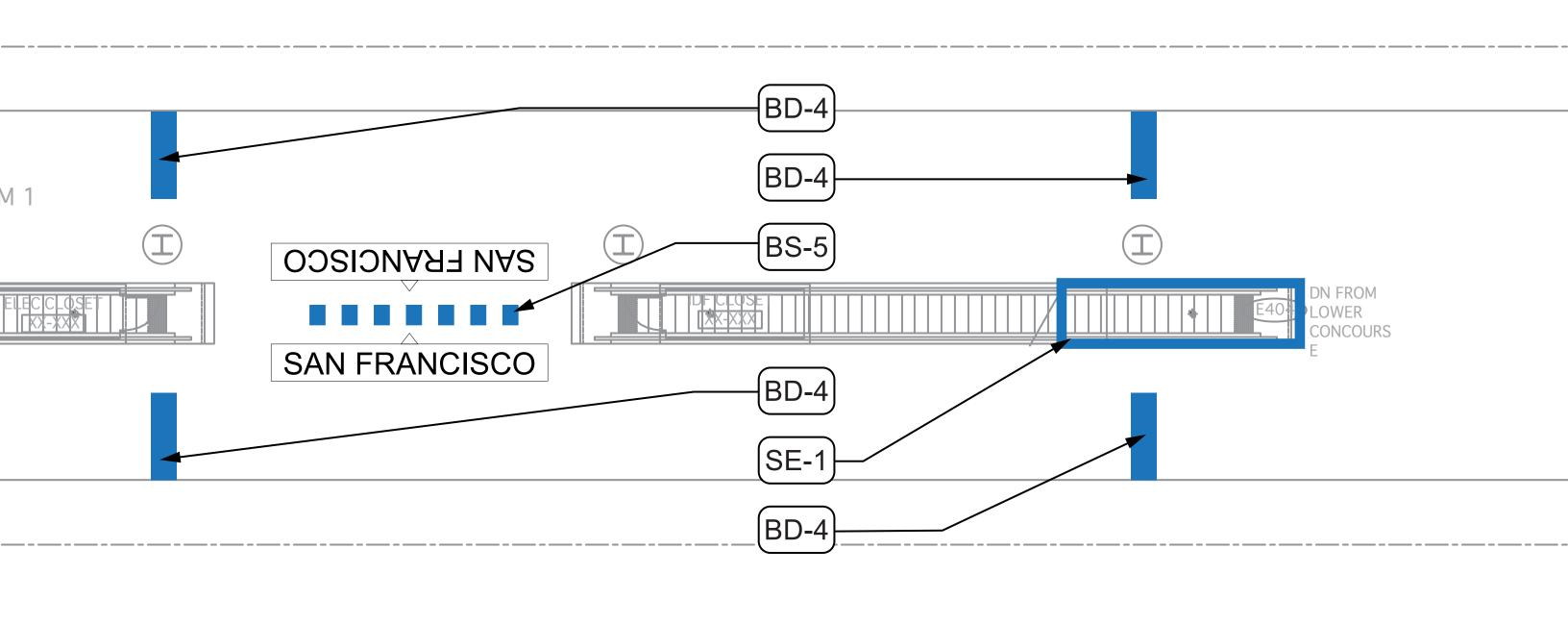
SIDE ELEVATION: STATION ID SIGN (BS-5)

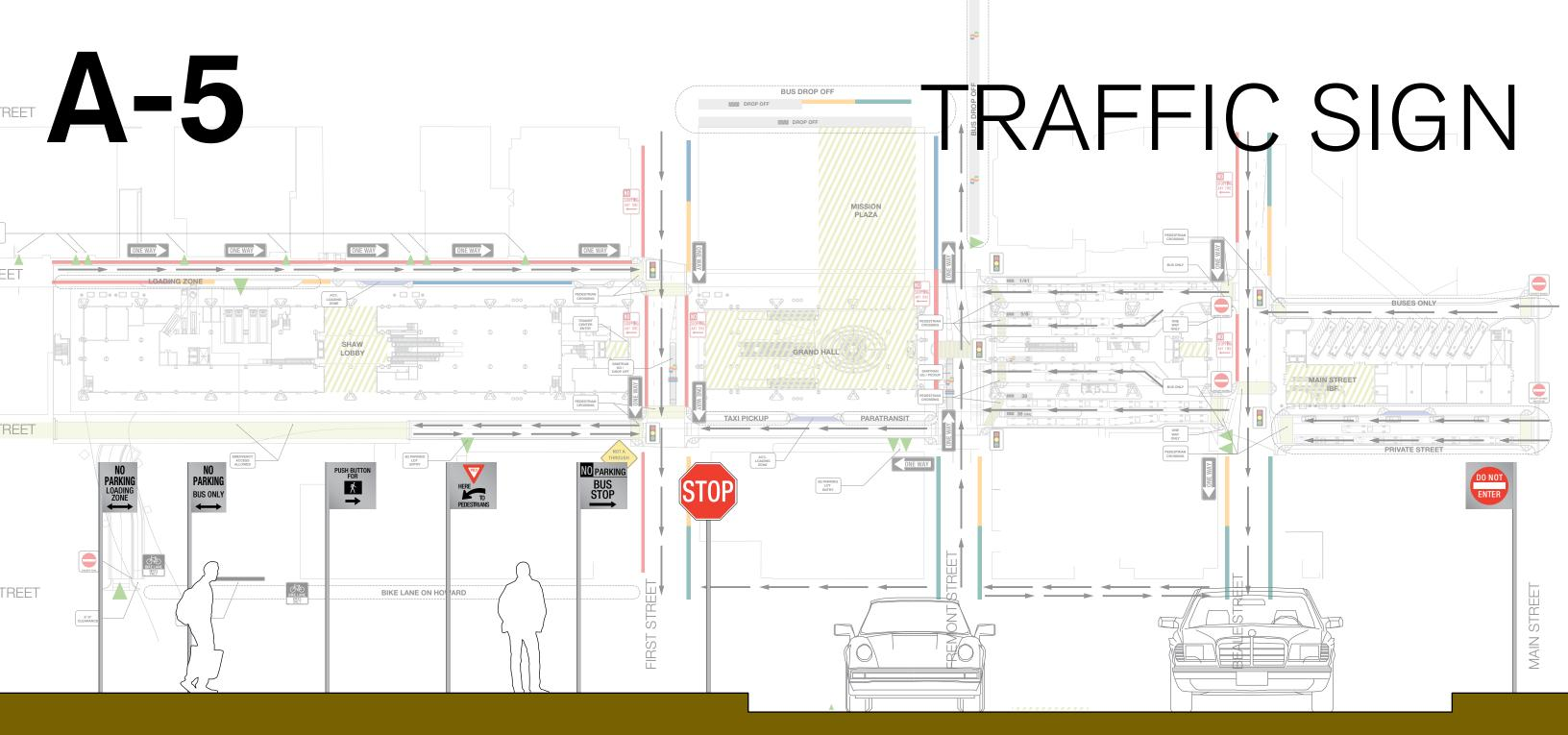
SCALE: 1/2" = 1'-0"



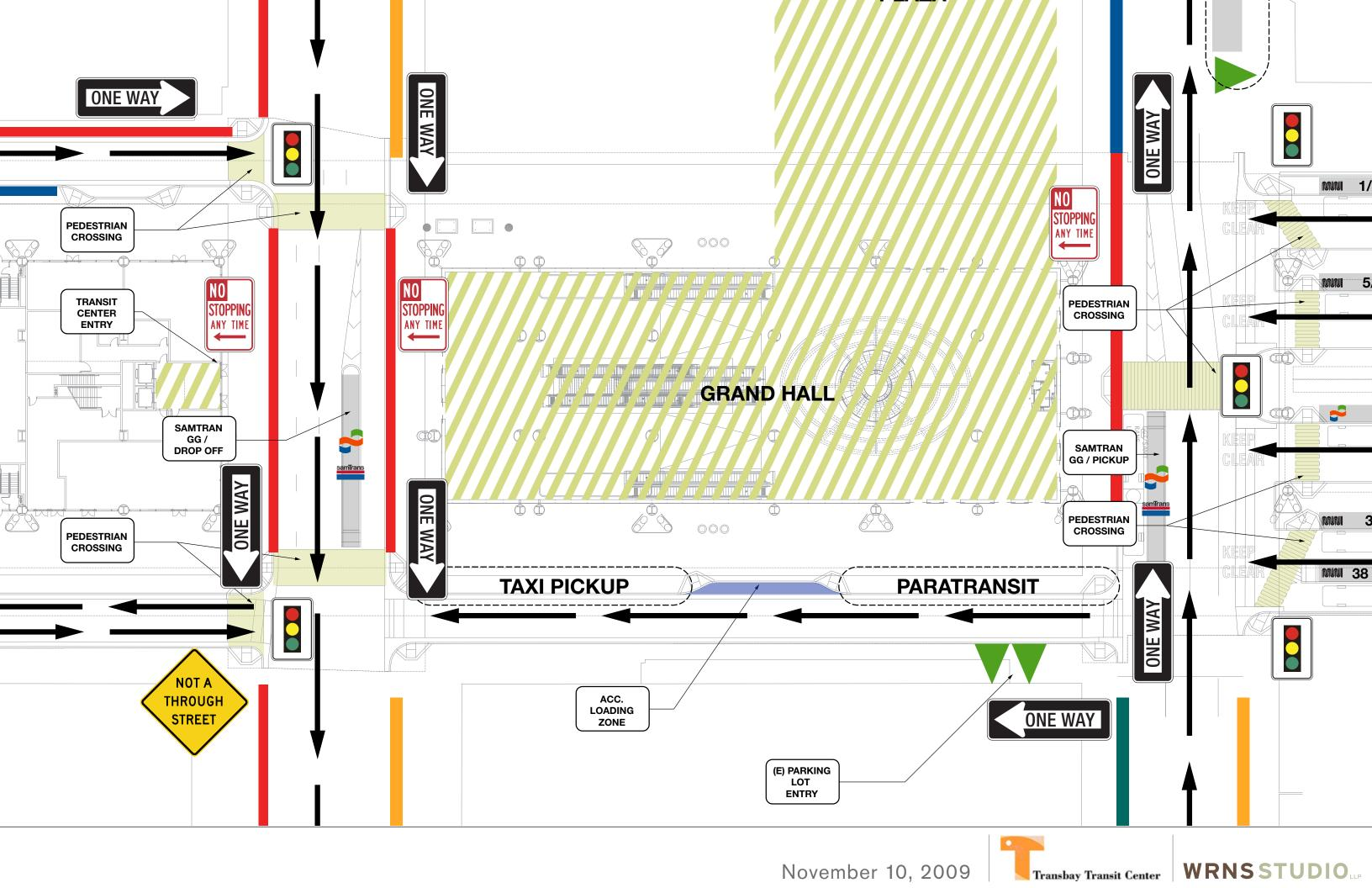
SKETCH: STATION ID SIGN (BS-5) SCALE: 1/4" = 1'-0"

TRANSIT WAYFINDING > EMBARK / DISEMBARK >		TRANSIT WAYFINDING > EMBARK / DISEMBARK >		TRANSIT WAYFINDING > EMBARK / DISEMBARK >	
PLATFORM ID (BD-4)		ESCALATOR SIGN (SE-1)		STATION ID SIGN (BS-5)	





TRAFFIC SIGNS



B

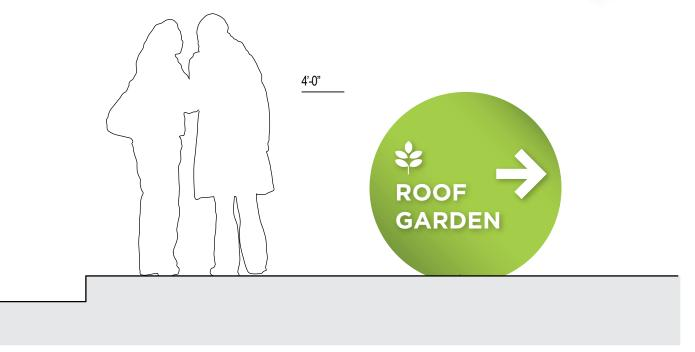
ROOF GARDEN



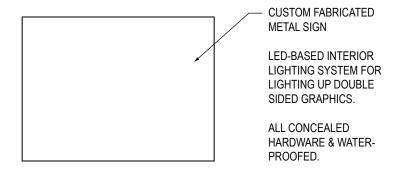
ROOF GARDEN > ID / ORIENTATION > **ROOF GARDEN DIRECTIONAL ID (R-1)**



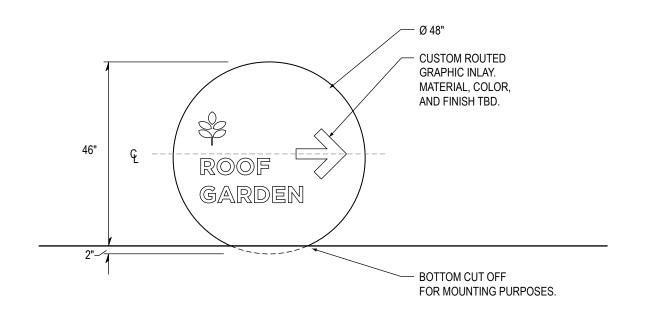
AXONOMETRIC VIEW: ROOF GARDEN DIRECTIONAL ID (R-1) SCALE : NTS



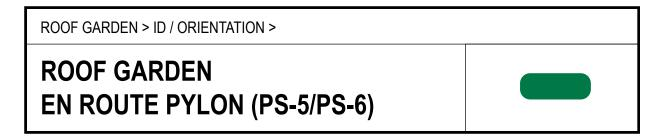
SKETCH: ROOF GARDEN DIRECTIONAL ID (R-1) SCALE: 1/2" = 1'-0"

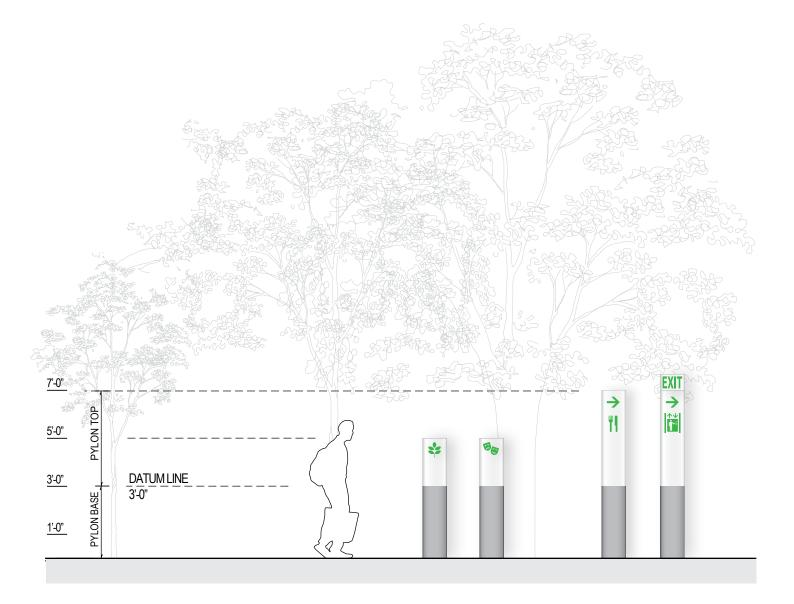


PLAN: ROOF GARDEN DIRECTIONAL ID (R-1) SCALE: 1/2" = 1'-0"

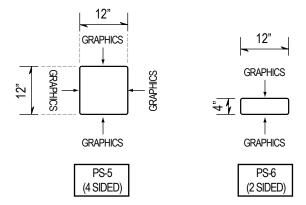


FRONT ELEVATION: ROOF GARDEN DIRECTIONAL ID (R-1) SCALE: 1/2" = 1'-0"



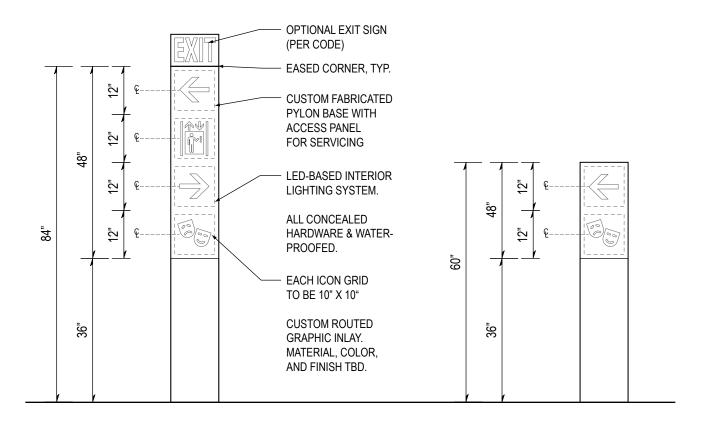


SKETCH: ROOF GARDEN EN ROUTE PYLON (PS-5/PS-6) SCALE: 1/4" = 1'-0"



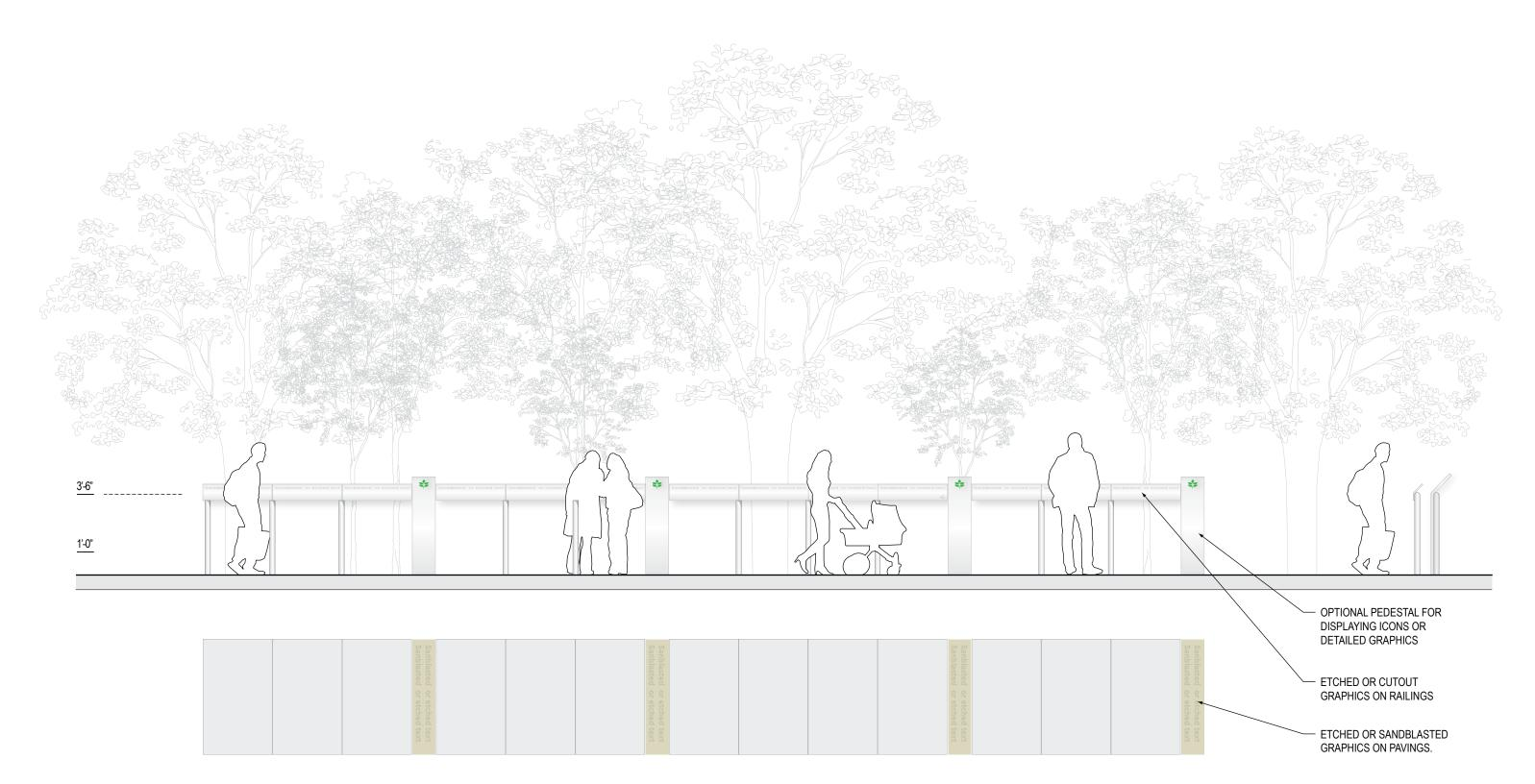
PLAN: ROOF GARDEN EN ROUTE PYLON (PS-5/PS-6)

SCALE: 1/2" = 1'-0"



FRONT ELEVATION : ROOF GARDEN EN ROUTE PYLON (PS-5/PS-6) SCALE : 1/2" = 1'-0"

ROOF GARDEN > ID / ORIENTATION > **ROOF GARDEN INTERPRETIVE GRAPHIS (R-2)**



SKETCH: ROOF GARDEN INTERPRETIVE GRAPHICS (R-2) SCALE: 1/4" = 1'-0"

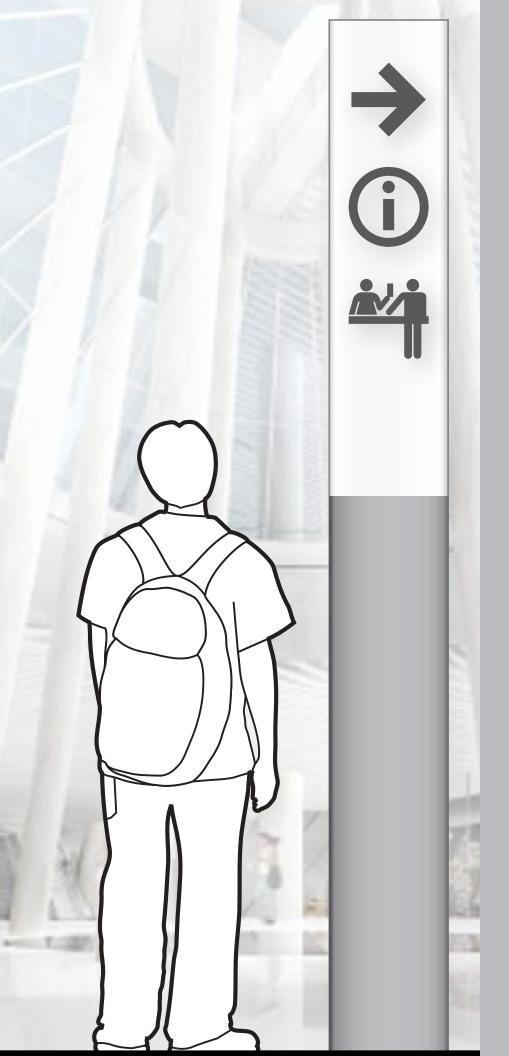


RETAIL SIGN




RETAIL SIGNAGE STANDARD>				
STORE ID & BLADE SIGN				



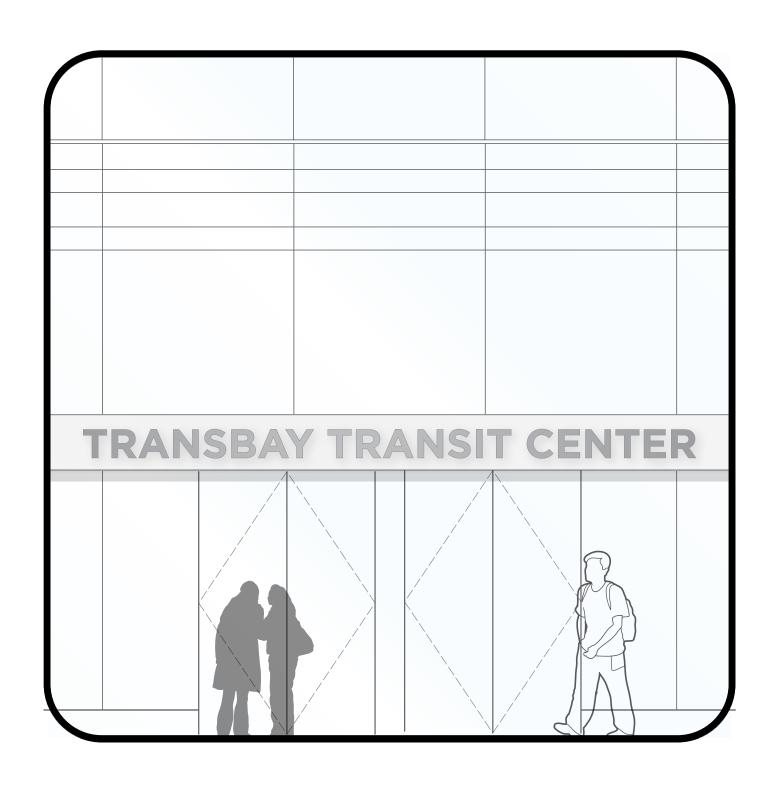


03 SCENARIO






































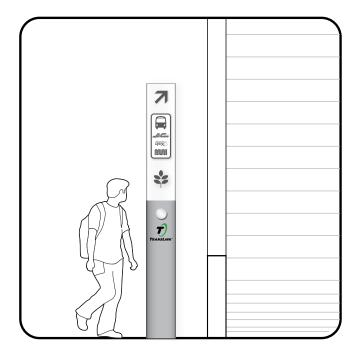


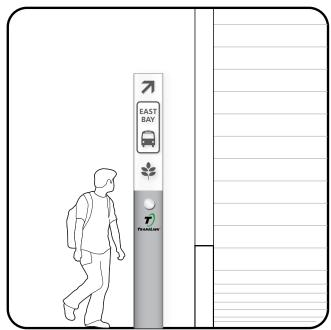
03 **SCENARIO**

Icon + Logo Options







































Icon + Logo Options

OPTION 1













OPTION 2
















OPTION 3



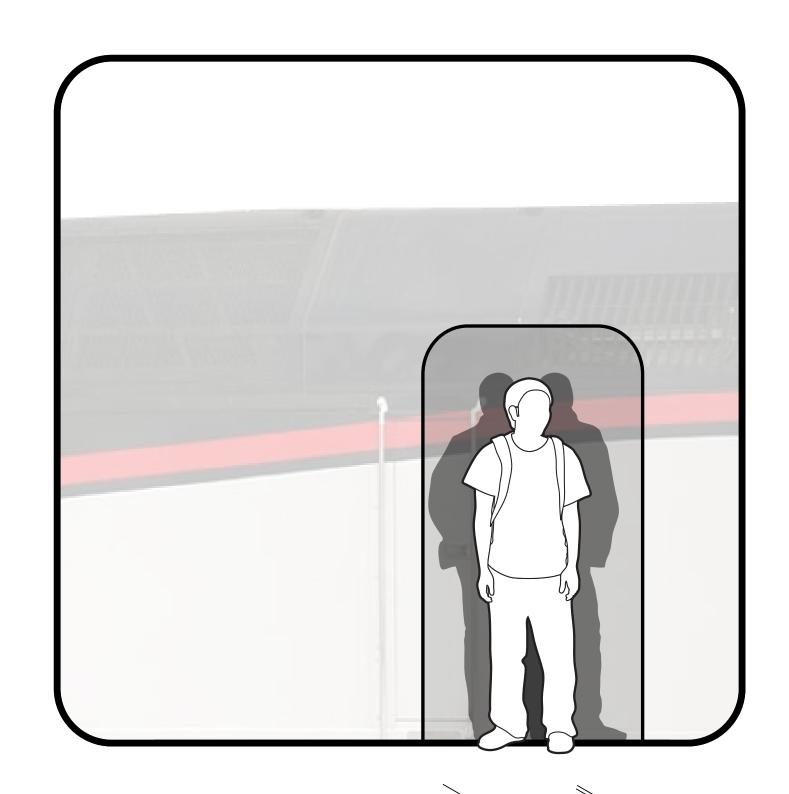
OPTION 4

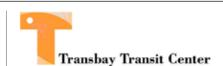







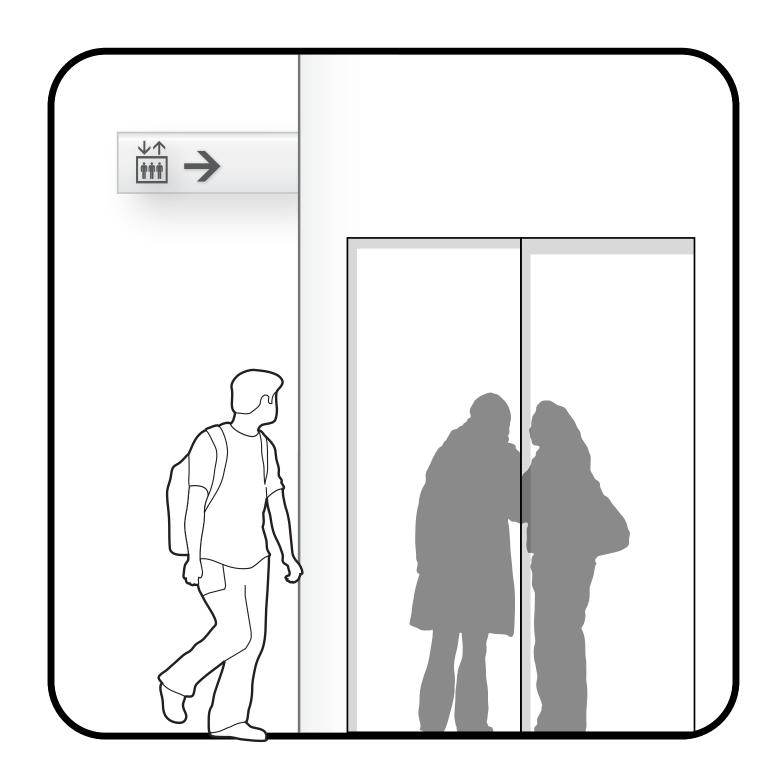


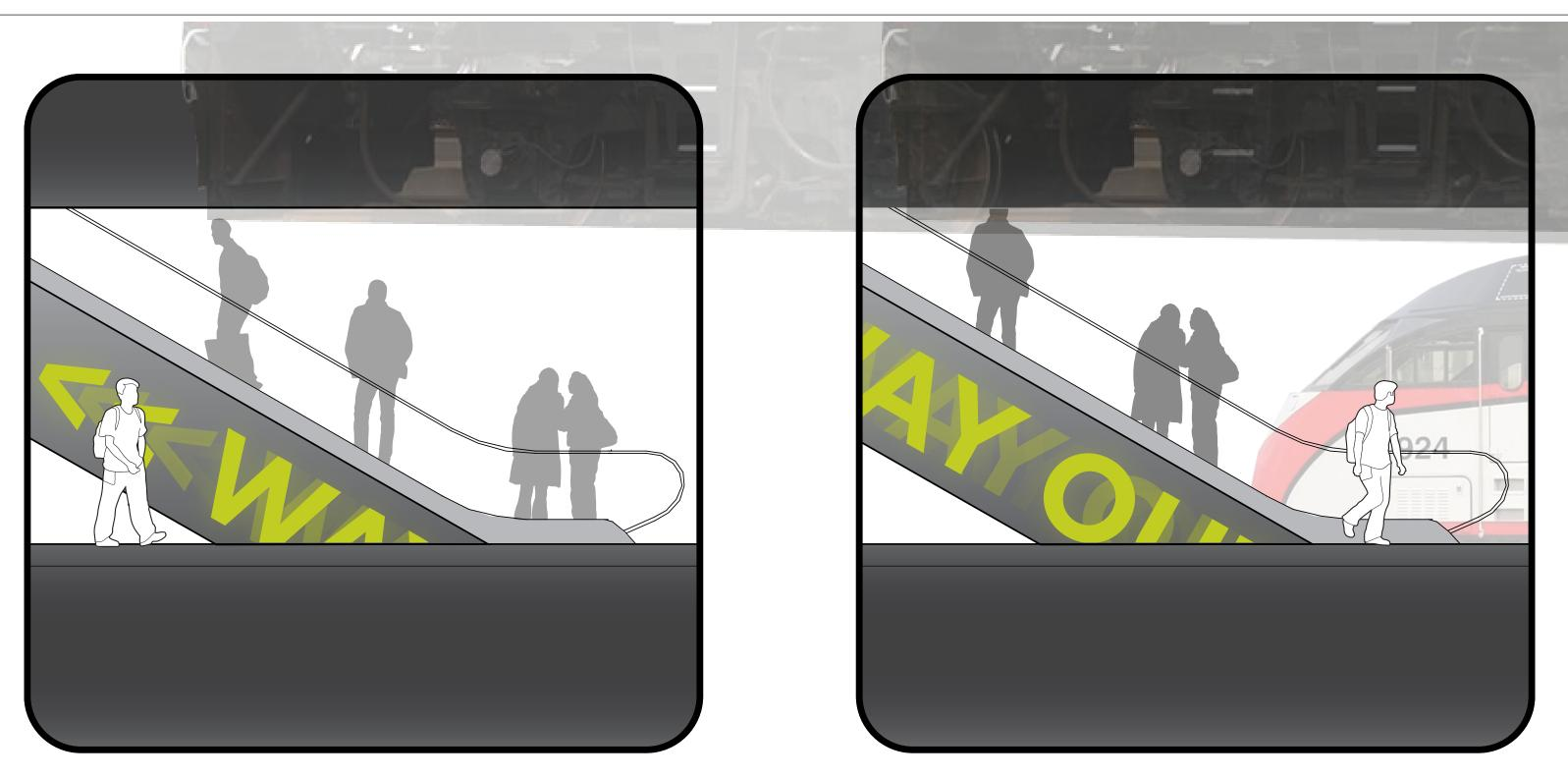














03 **SCENARIO**

















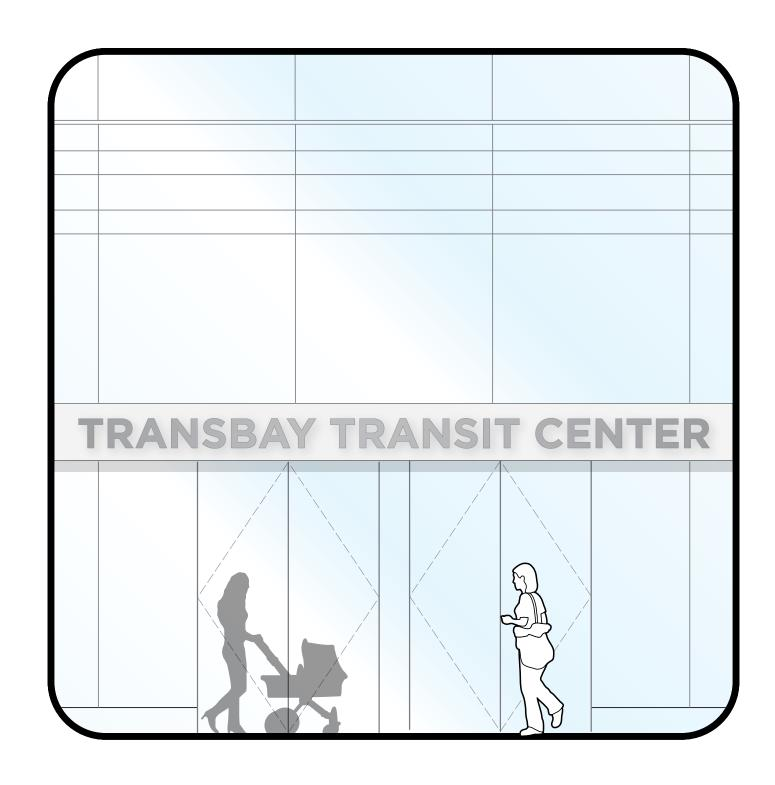
03 Grand Hall to Roof Garden

03 Grand Hall to Roof Garden



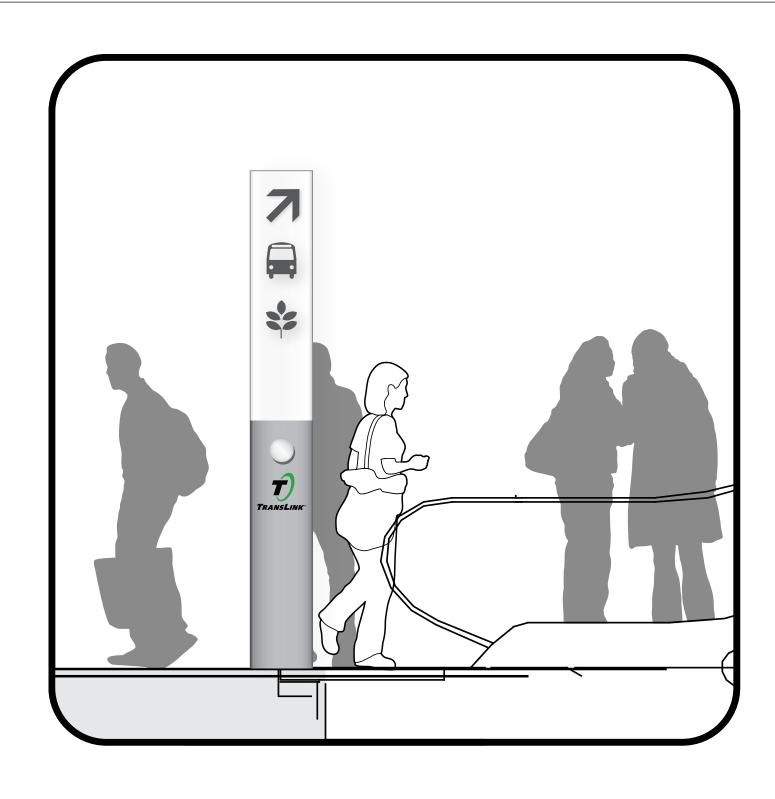



03 Grand Hall to Roof Garden



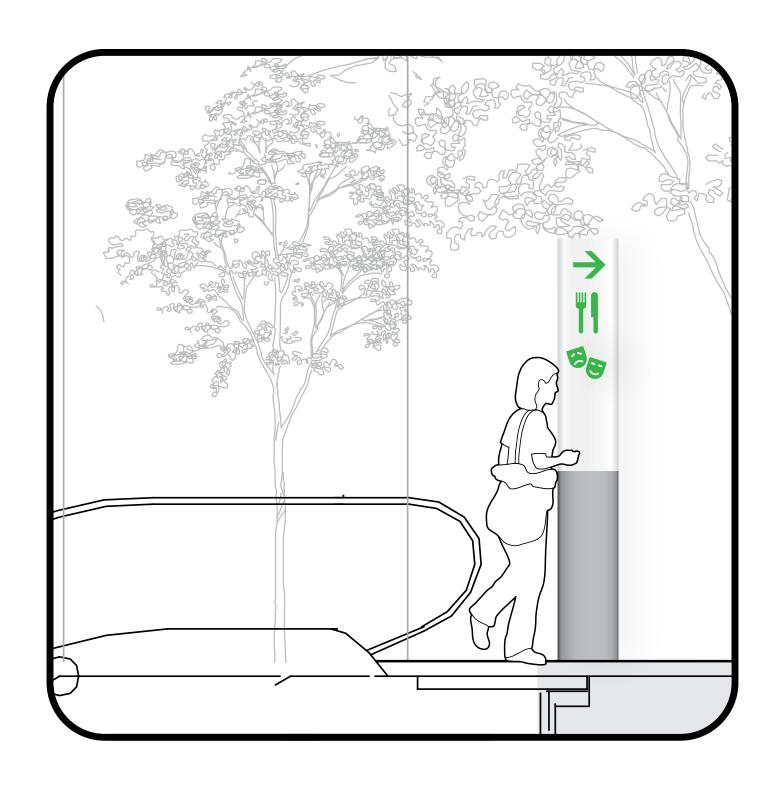



03 Grand Hall to Roof Garden

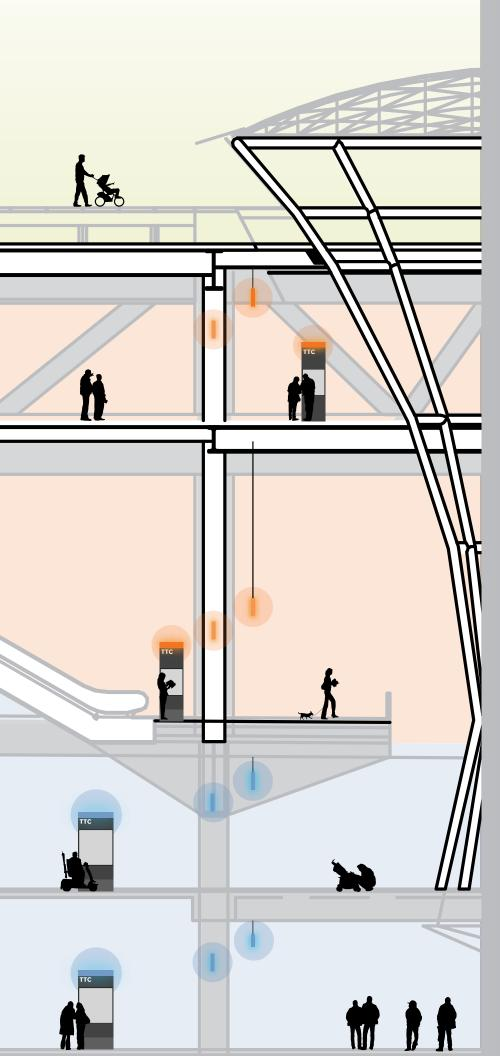




03 Grand Hall to Roof Garden



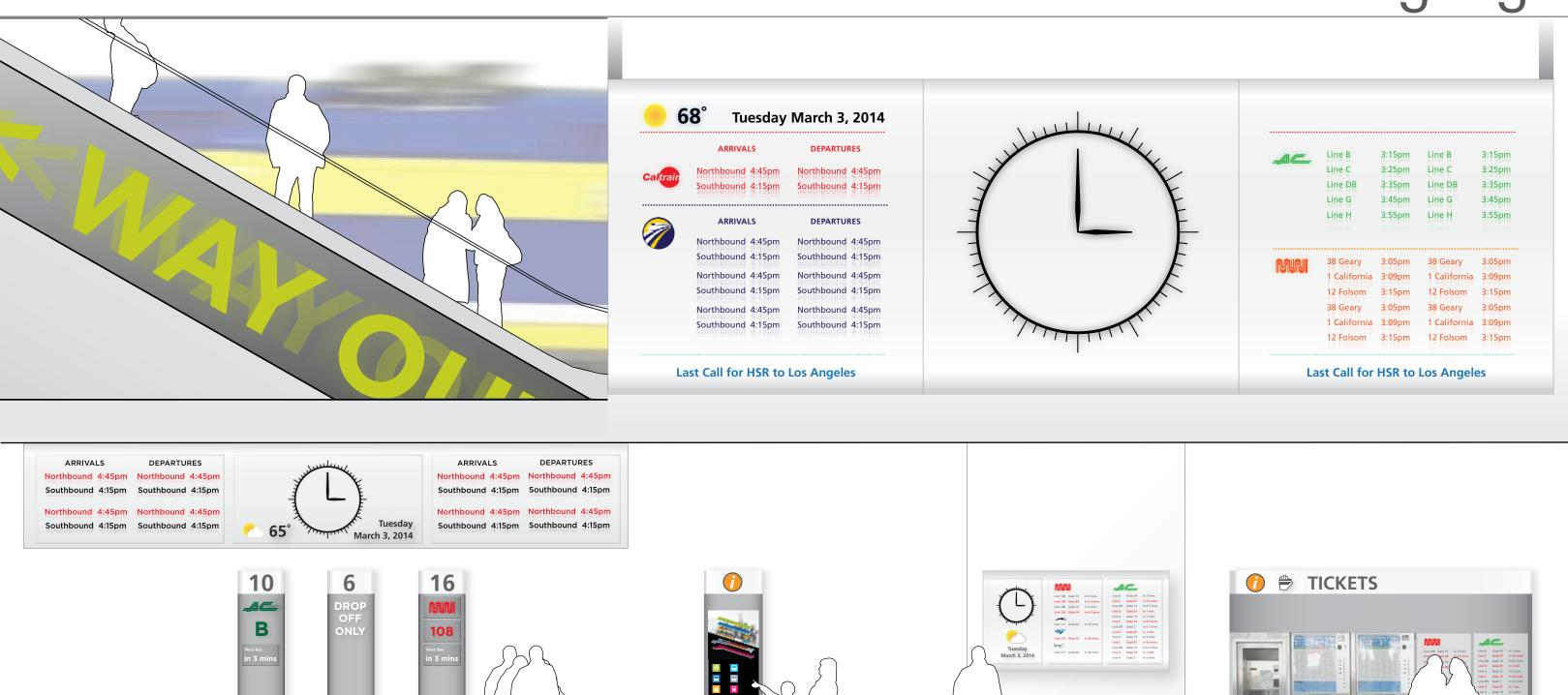




04 INFORMATION / INTERFACE

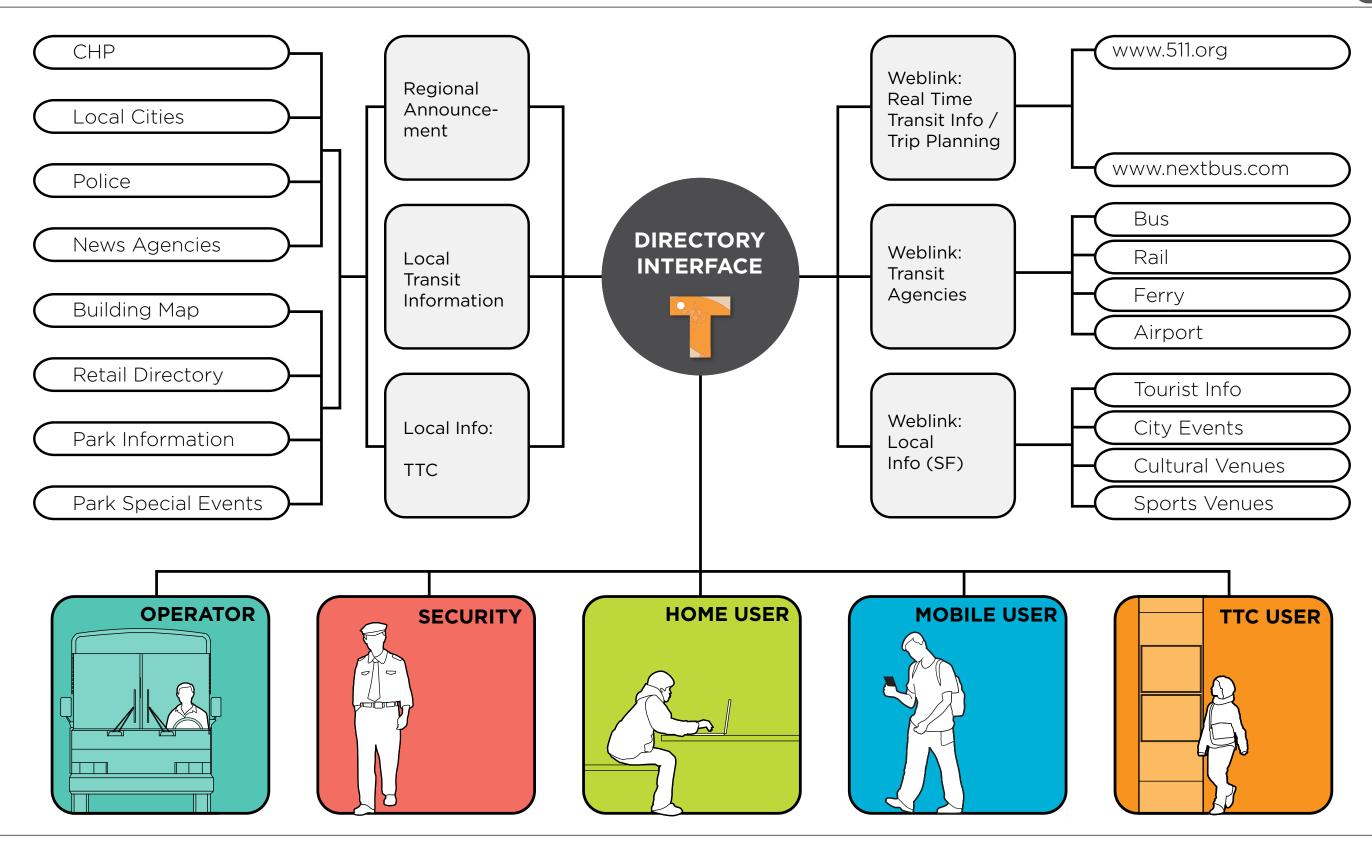
04 INFORMATION / INTERFACE


Information Signage



04 INFORMATION / INTERFACE

Interface Diagram



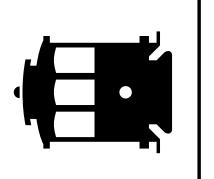


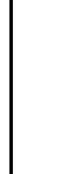






Elevator




















Ticket Agent





05 I CONTENT

Font

ABCDEFGHIJKLMNOPQRSTUVWXYZ abcdefghijklmnopqrstuvwxyz 0123456789

Frutiger 45 Light

ABCDEFGHIJKLMNOPQRSTUVWXYZ abcdefghijklmnopqrstuvwxyz 0123456789

Frutiger 55 Roman

ABCDEFGHIJKLMNOPQRSTUVWXYZ abcdefghijklmnopqrstuvwxyz 0123456789

Frutiger 65 Bold

ABCDEFGHIJKLMNOPQRSTUVWXYZ abcdefghijklmnopqrstuvwxyz 0123456789

Frutiger 75 Black



05 i CONTENT

Icons































































































































































05 i CONTENT

Logos

































































PMS 3298




































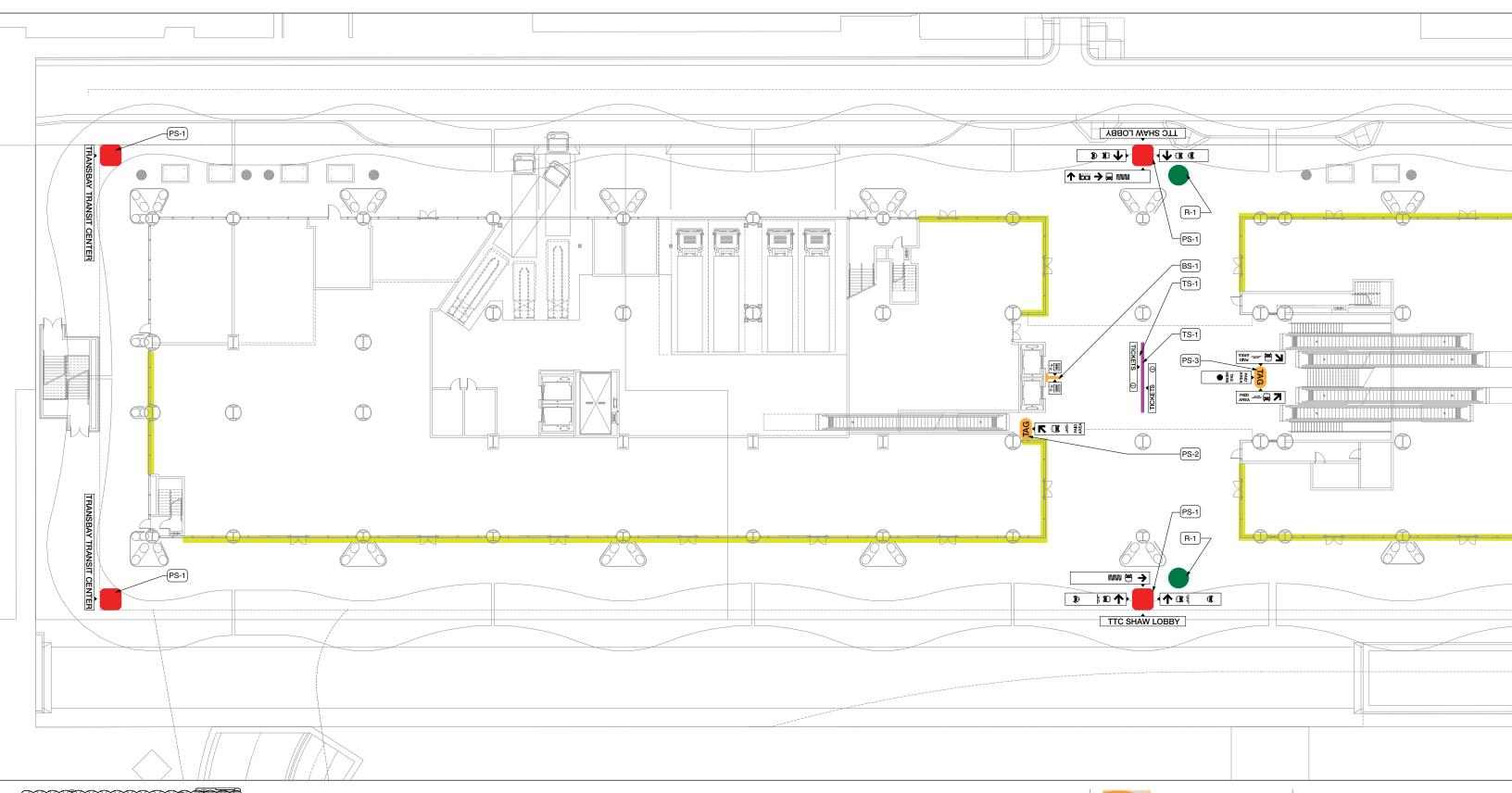


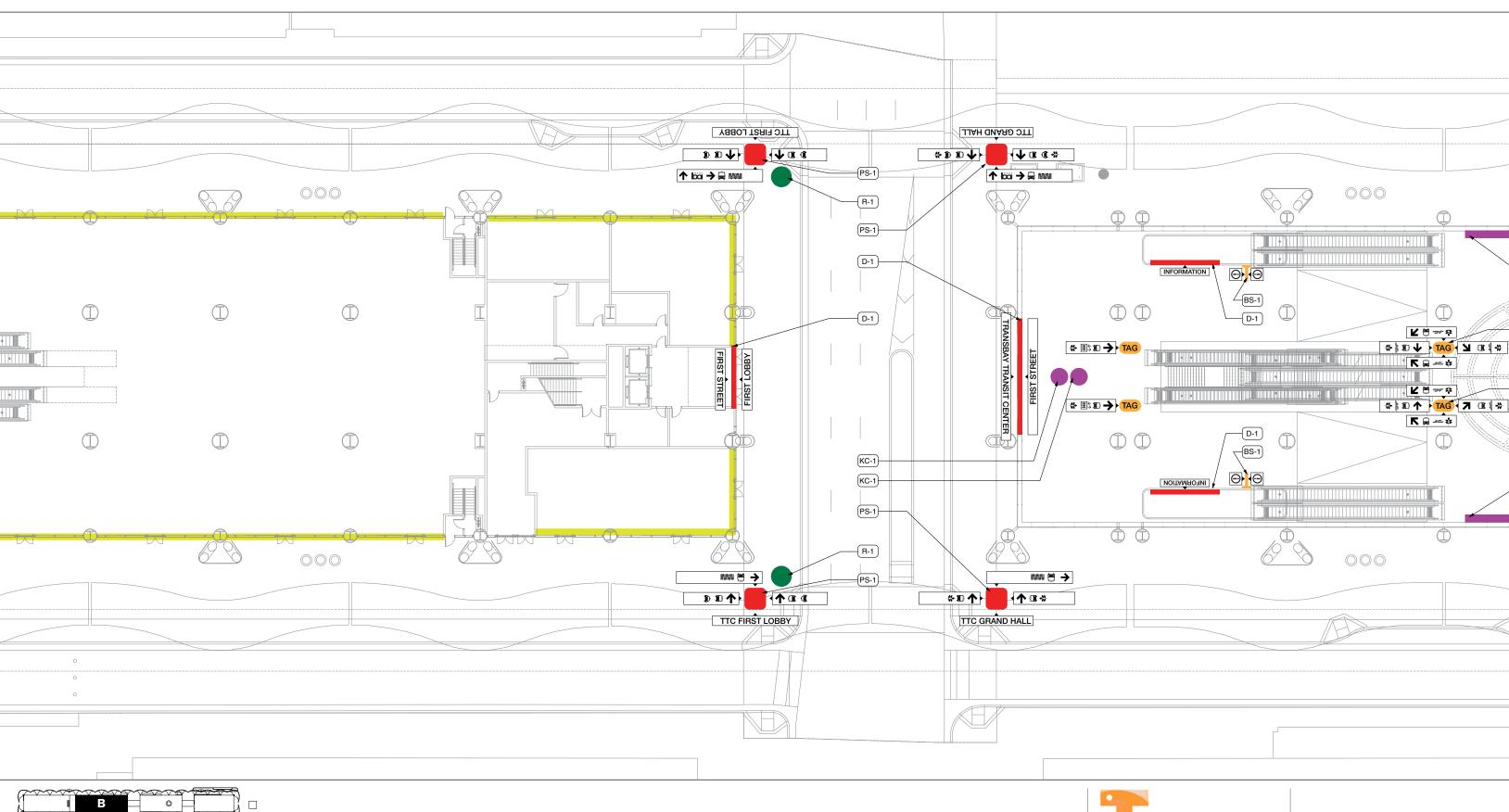


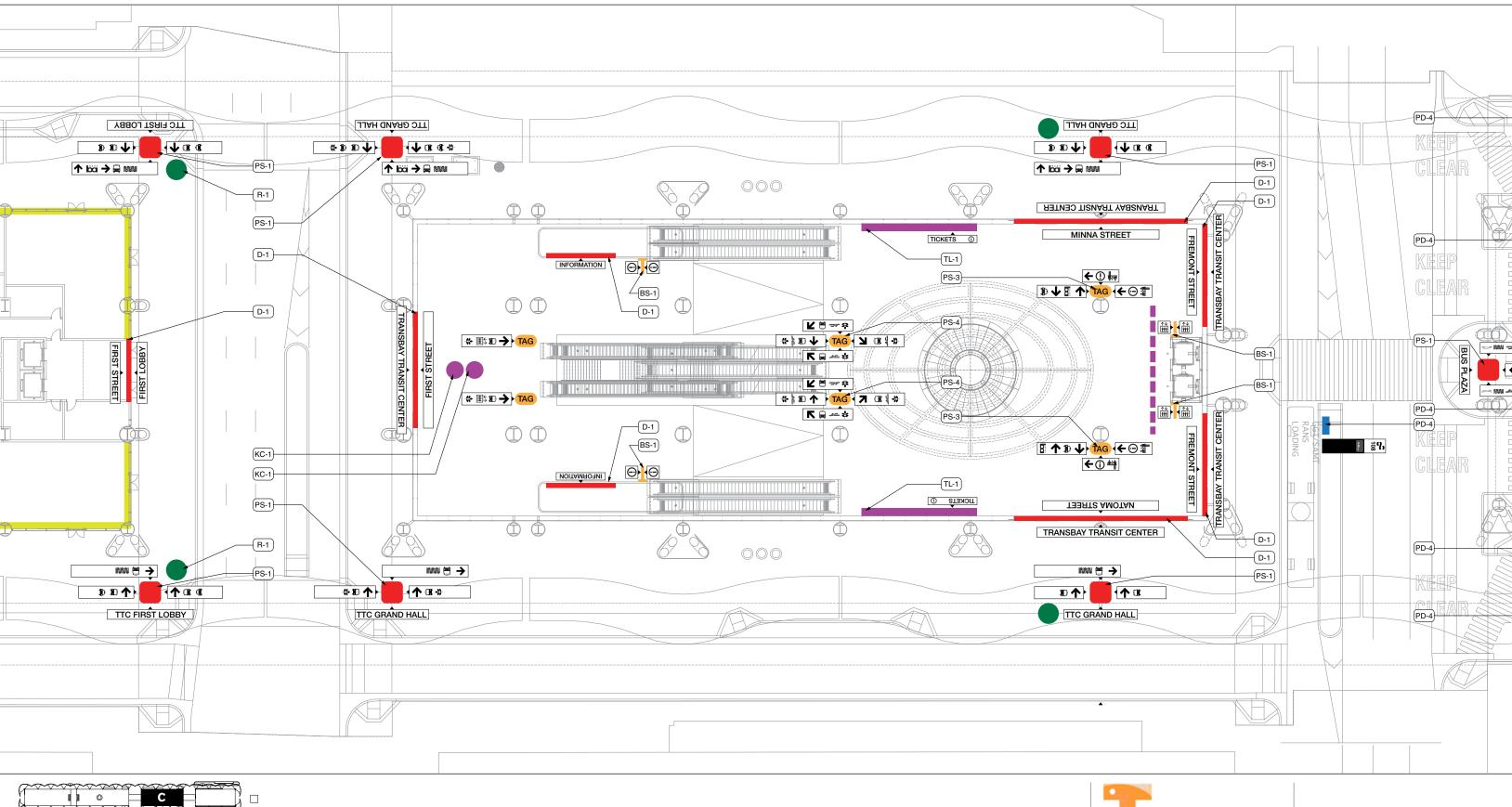


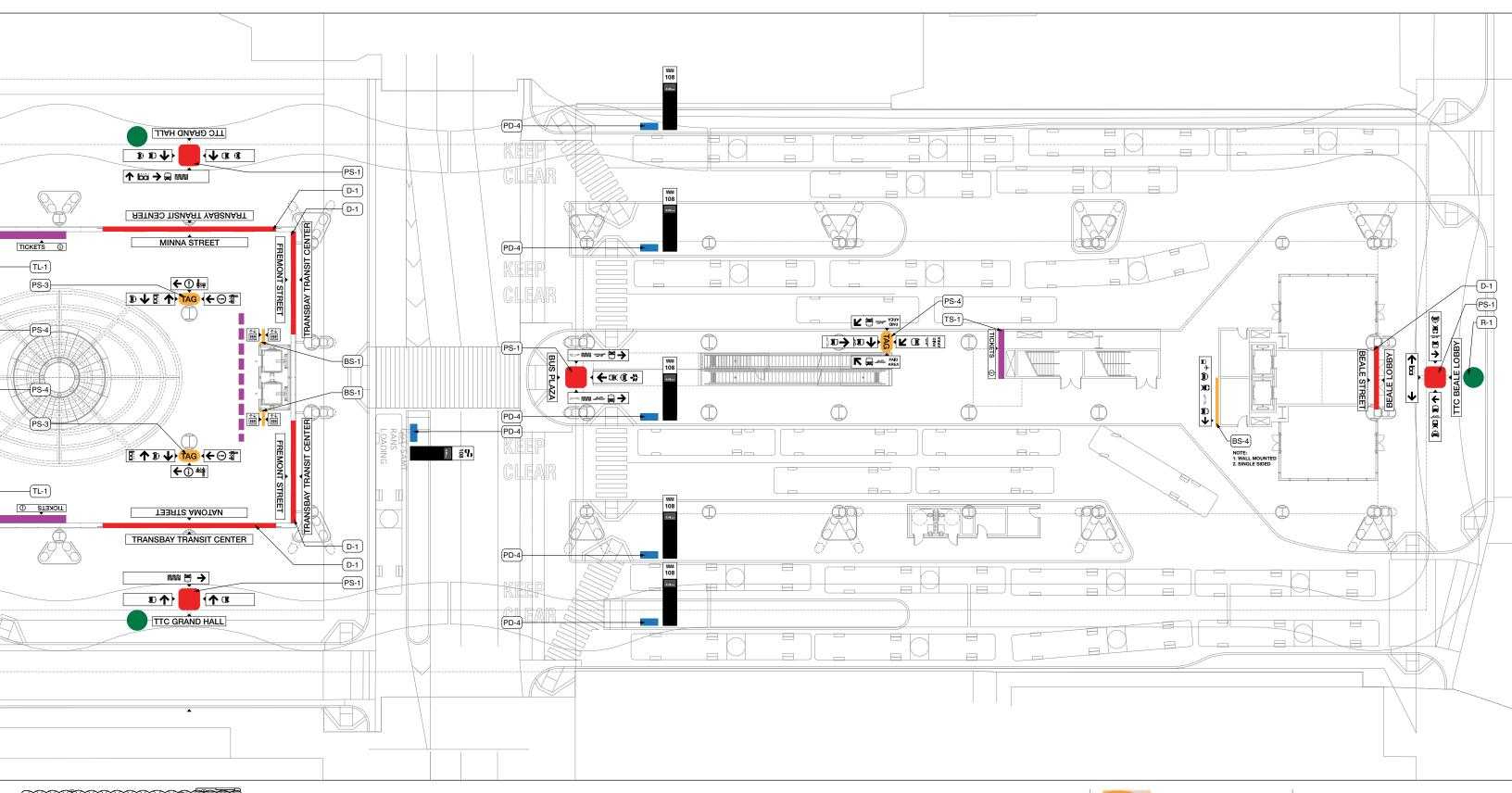


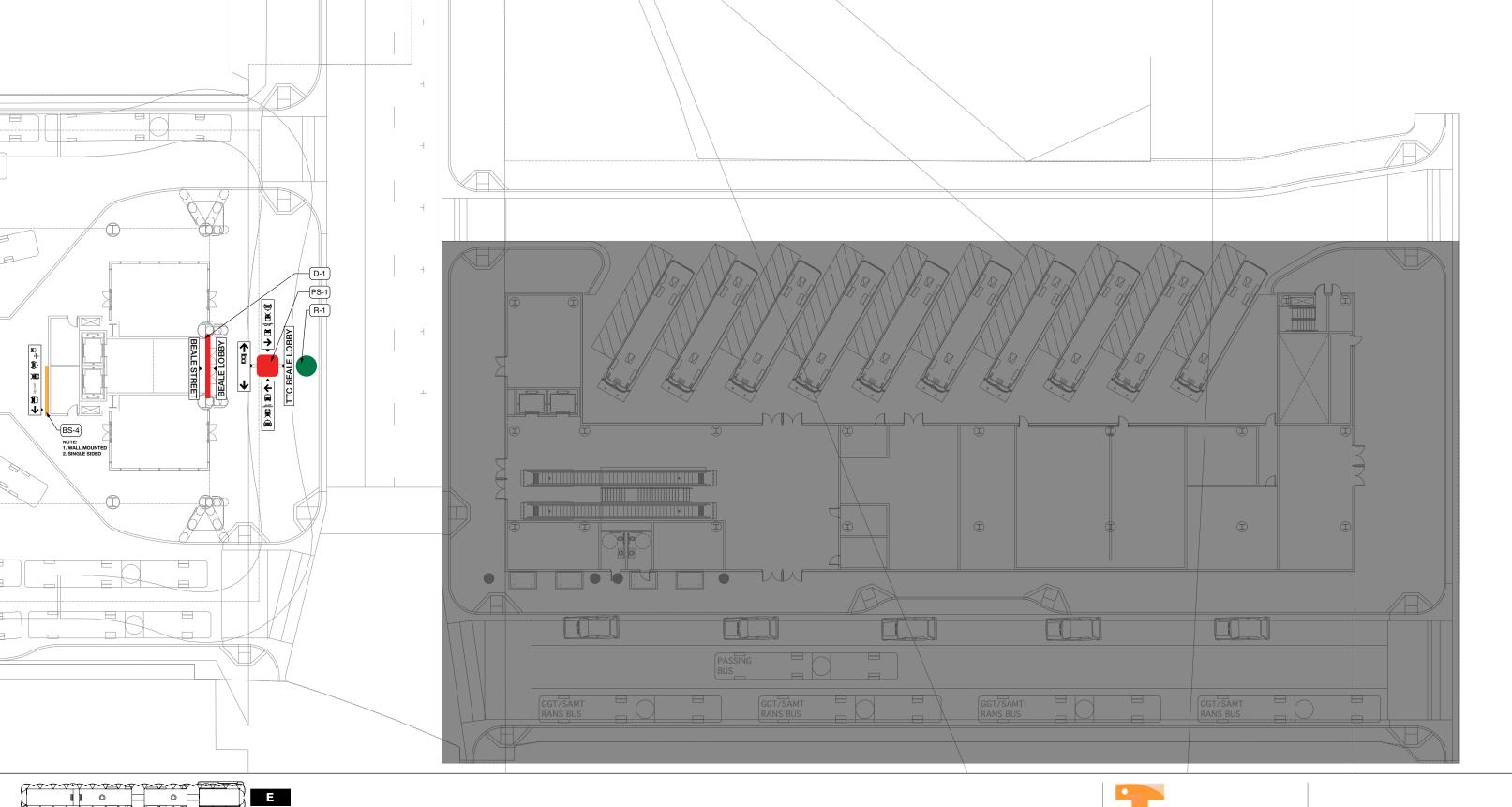
Appendix SIGN LOCATIONS



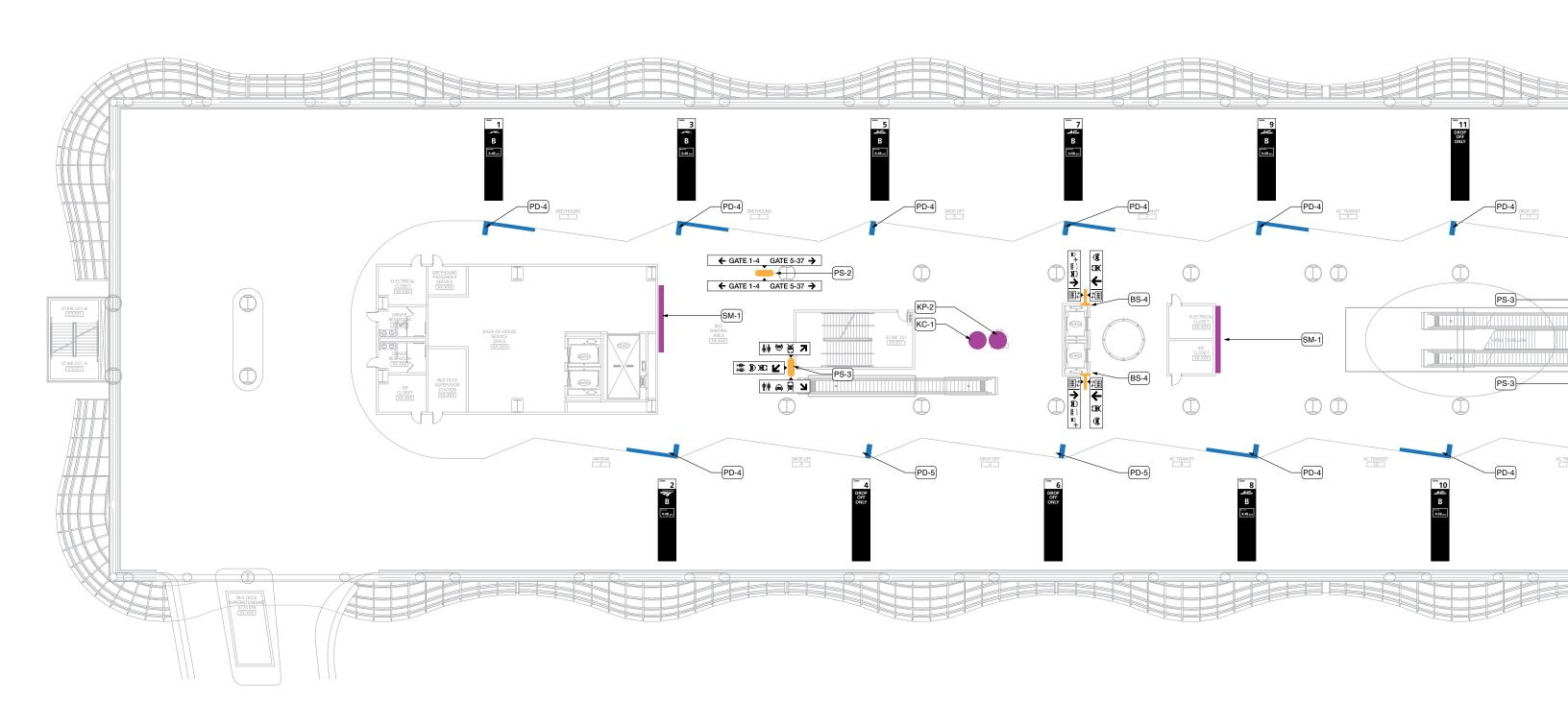


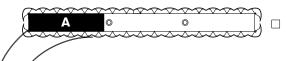






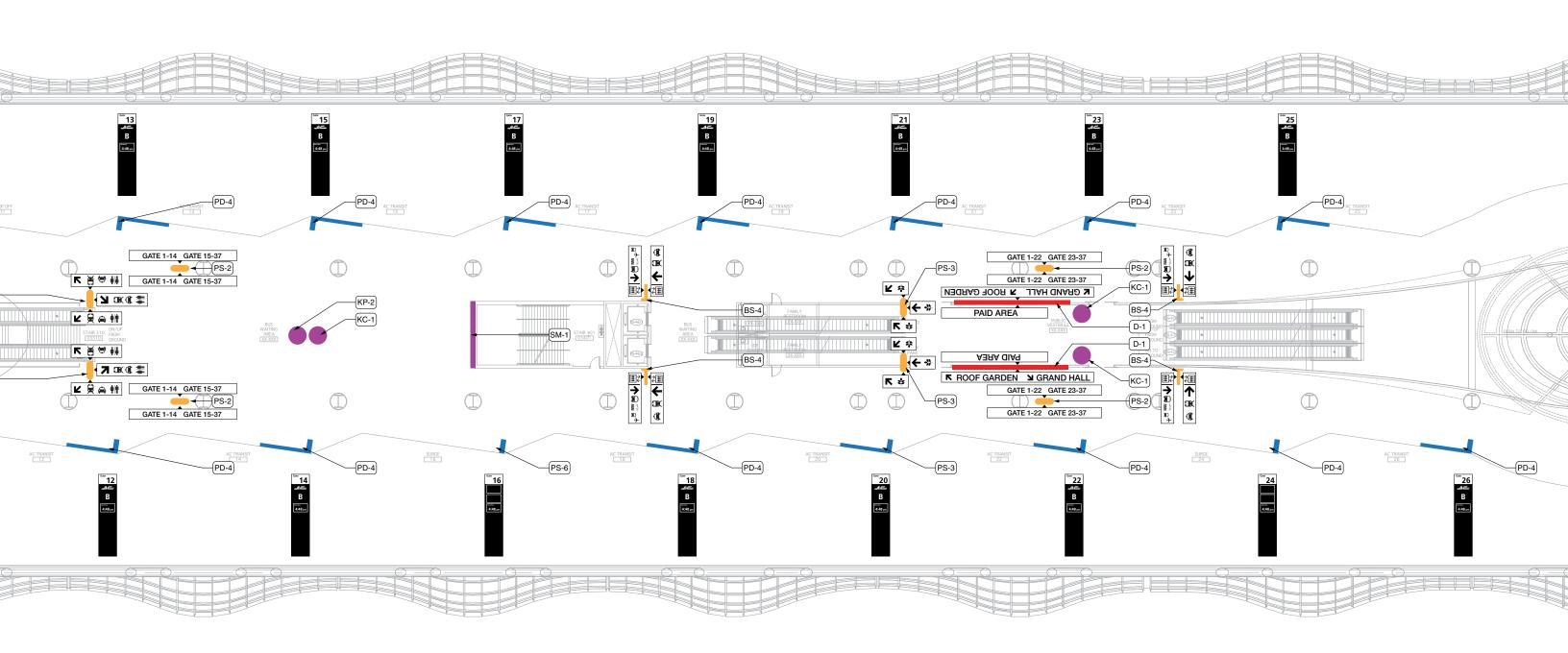
3 Bus Deck



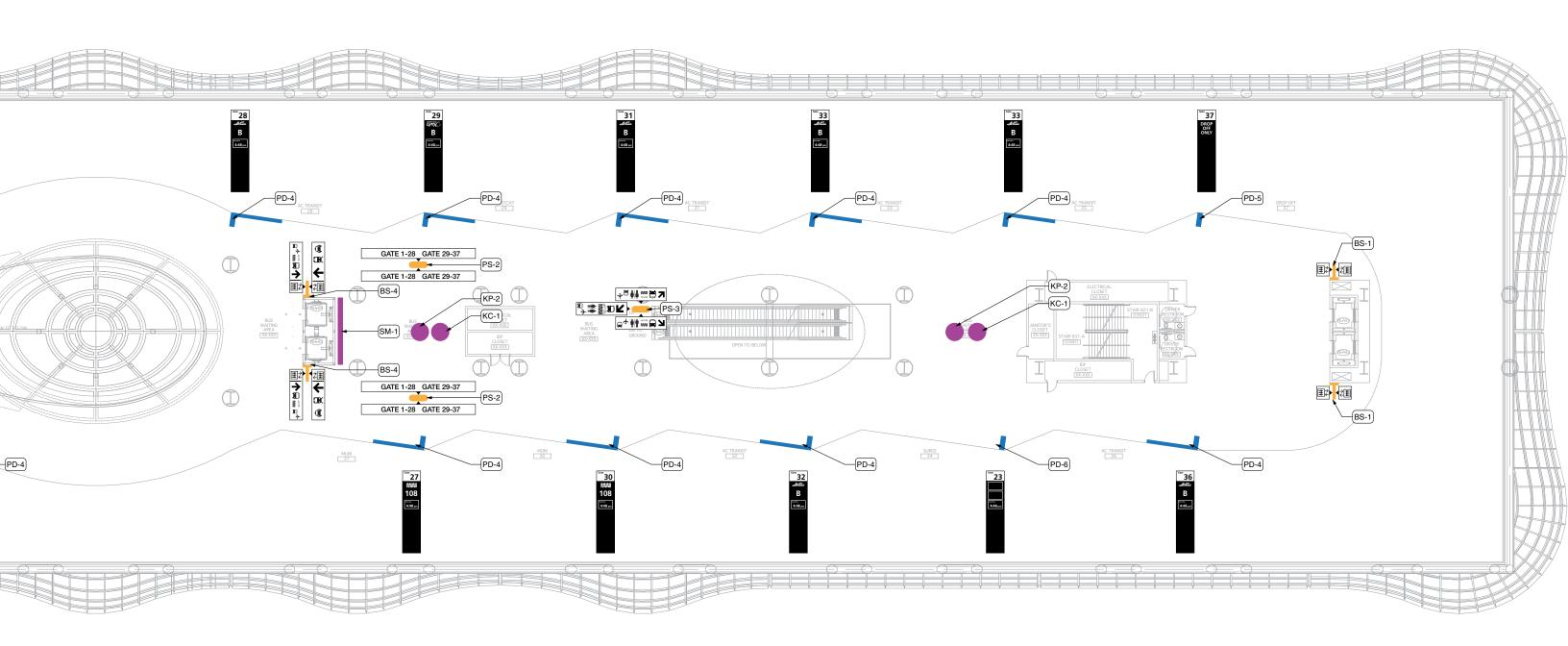




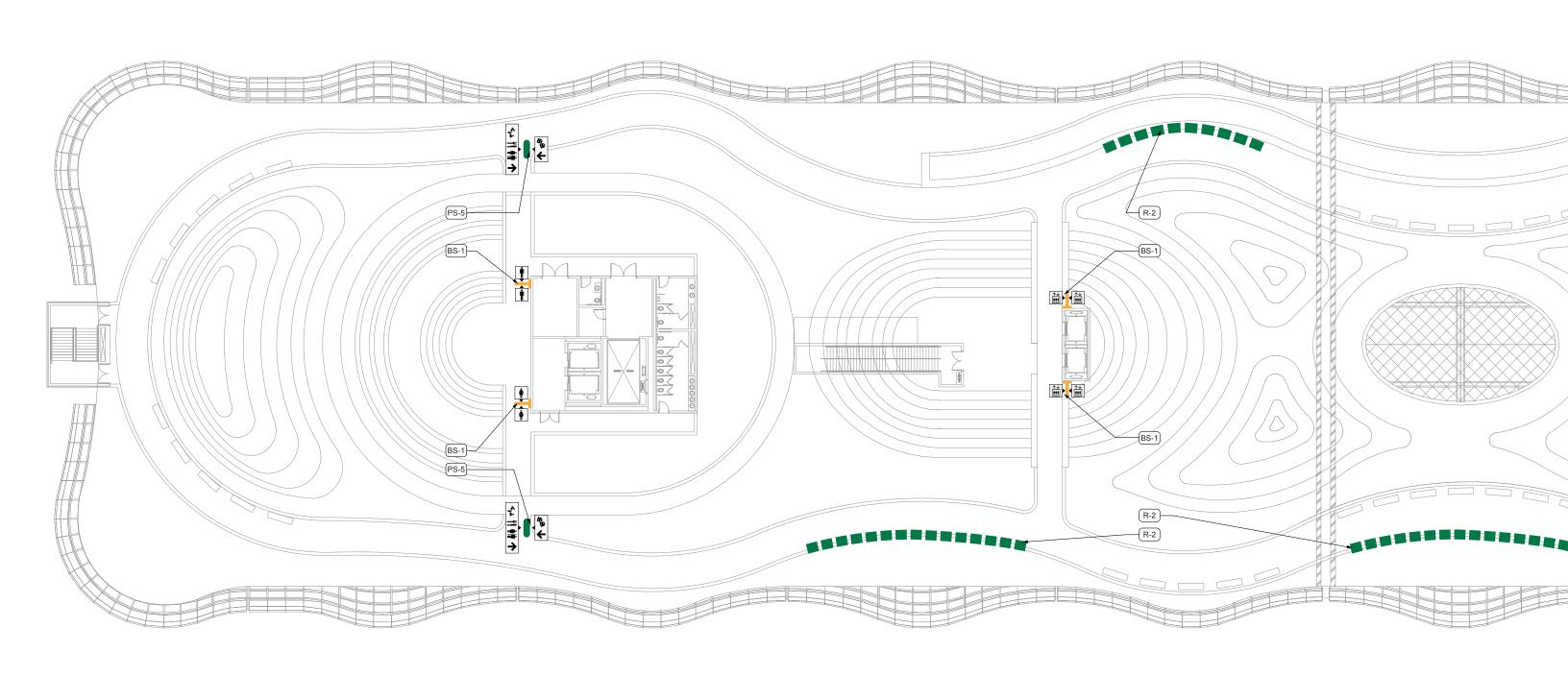
3 Bus Deck

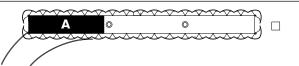



3 Bus Deck



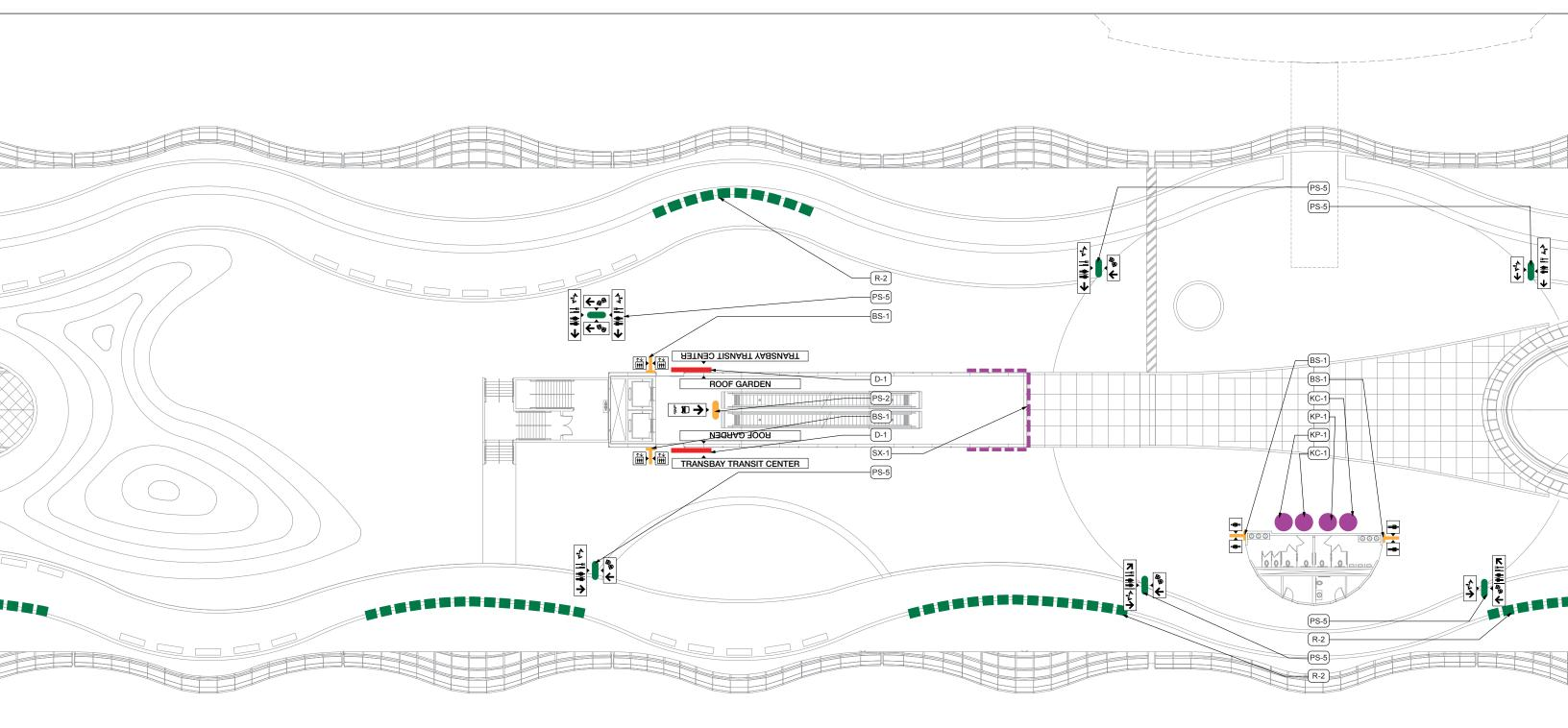
4 Roof Garden



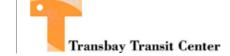




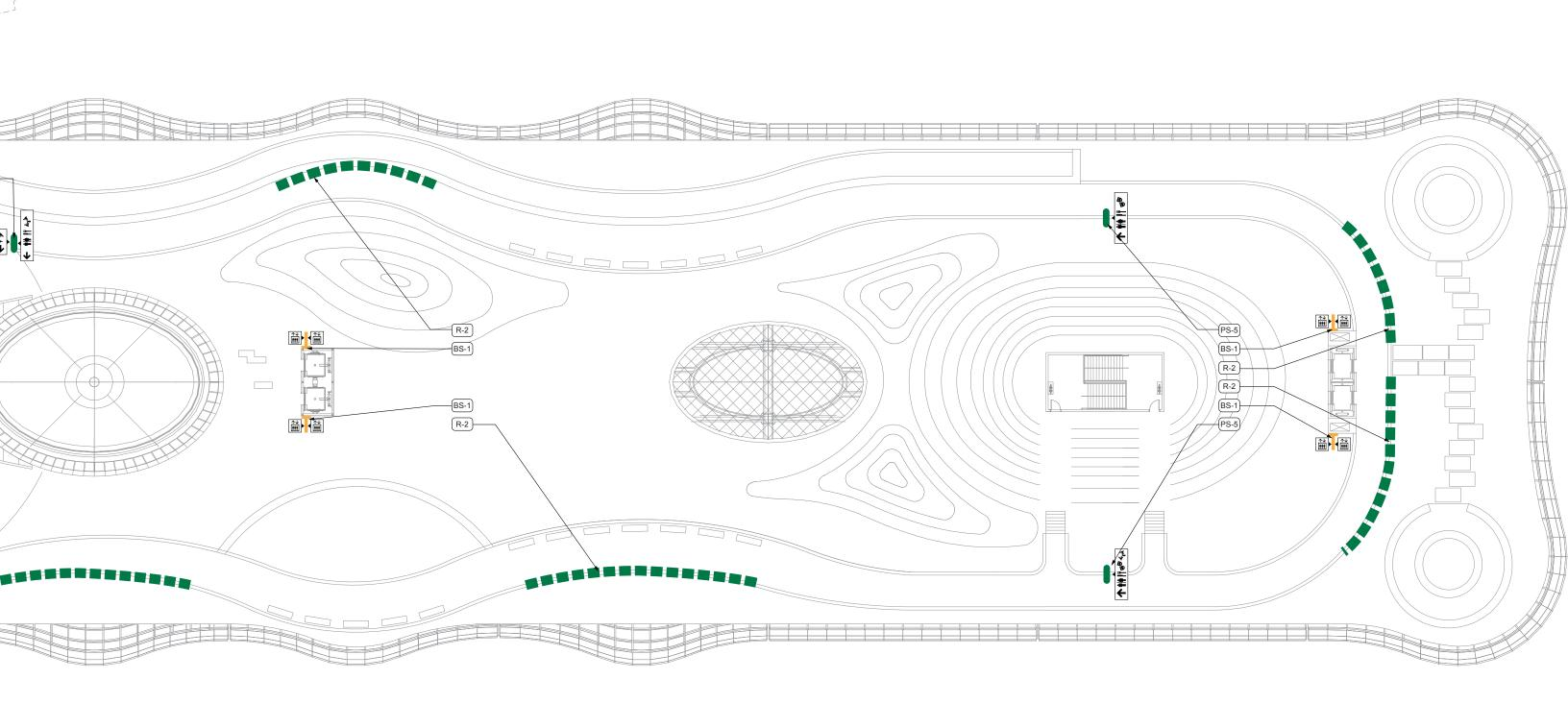
4 Roof Garden



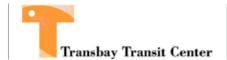


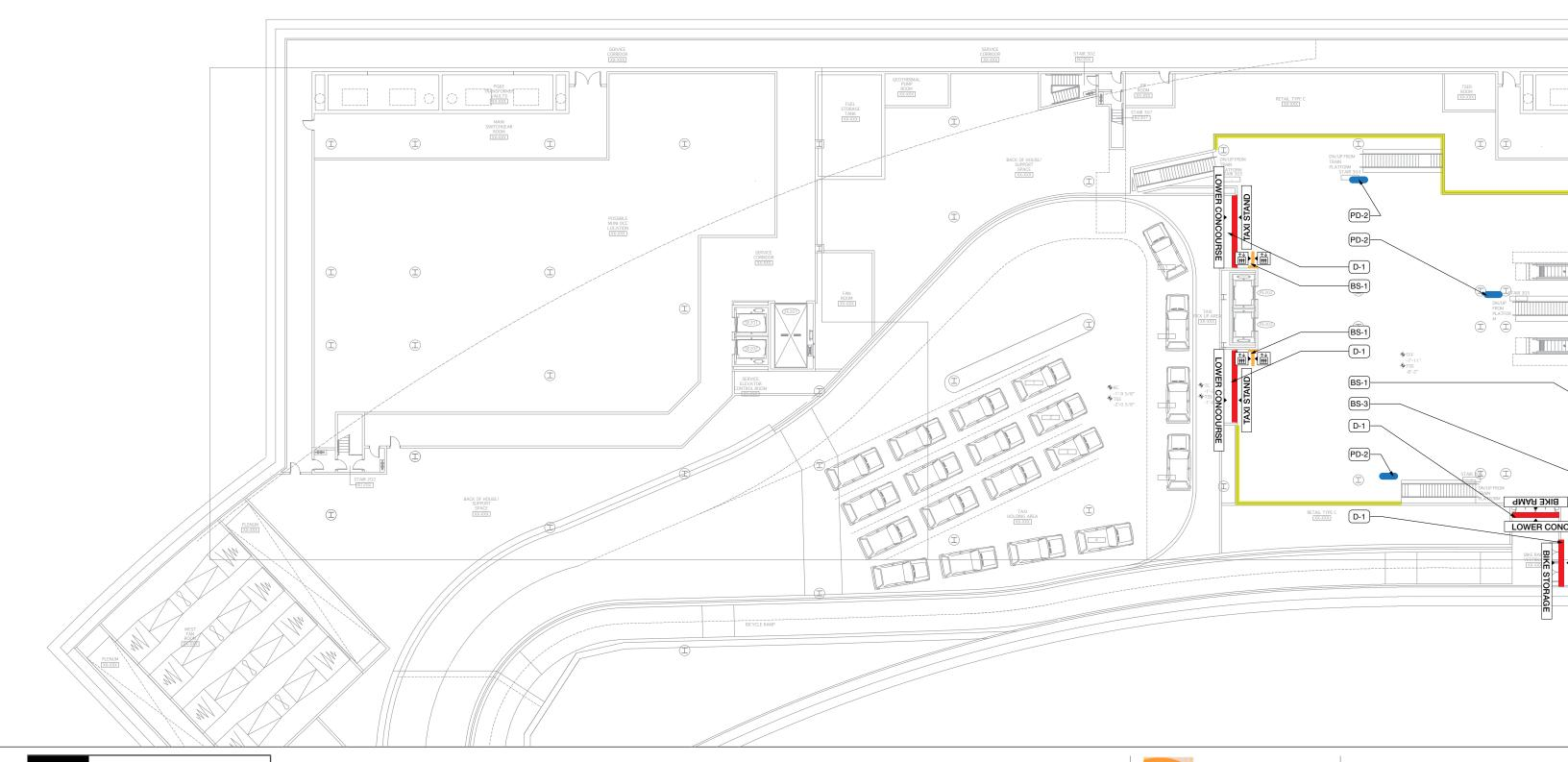


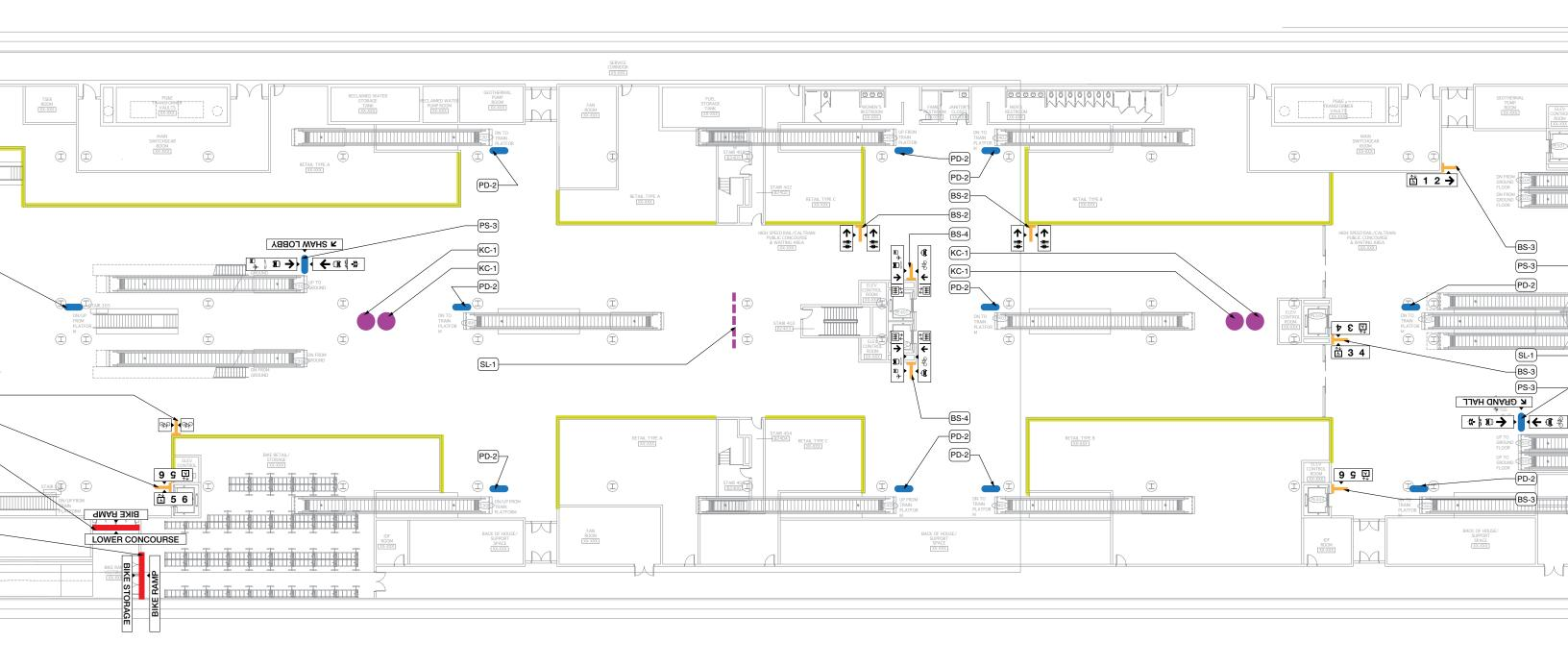
4 Roof Garden



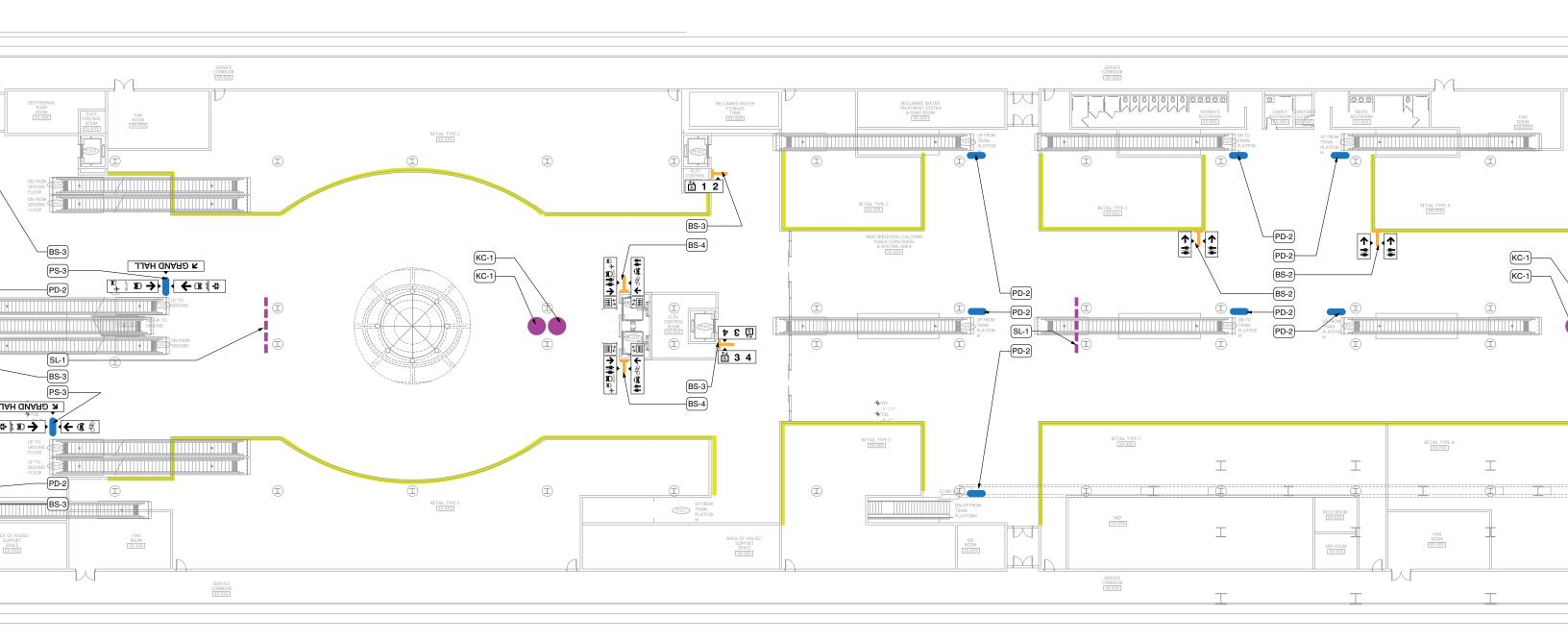




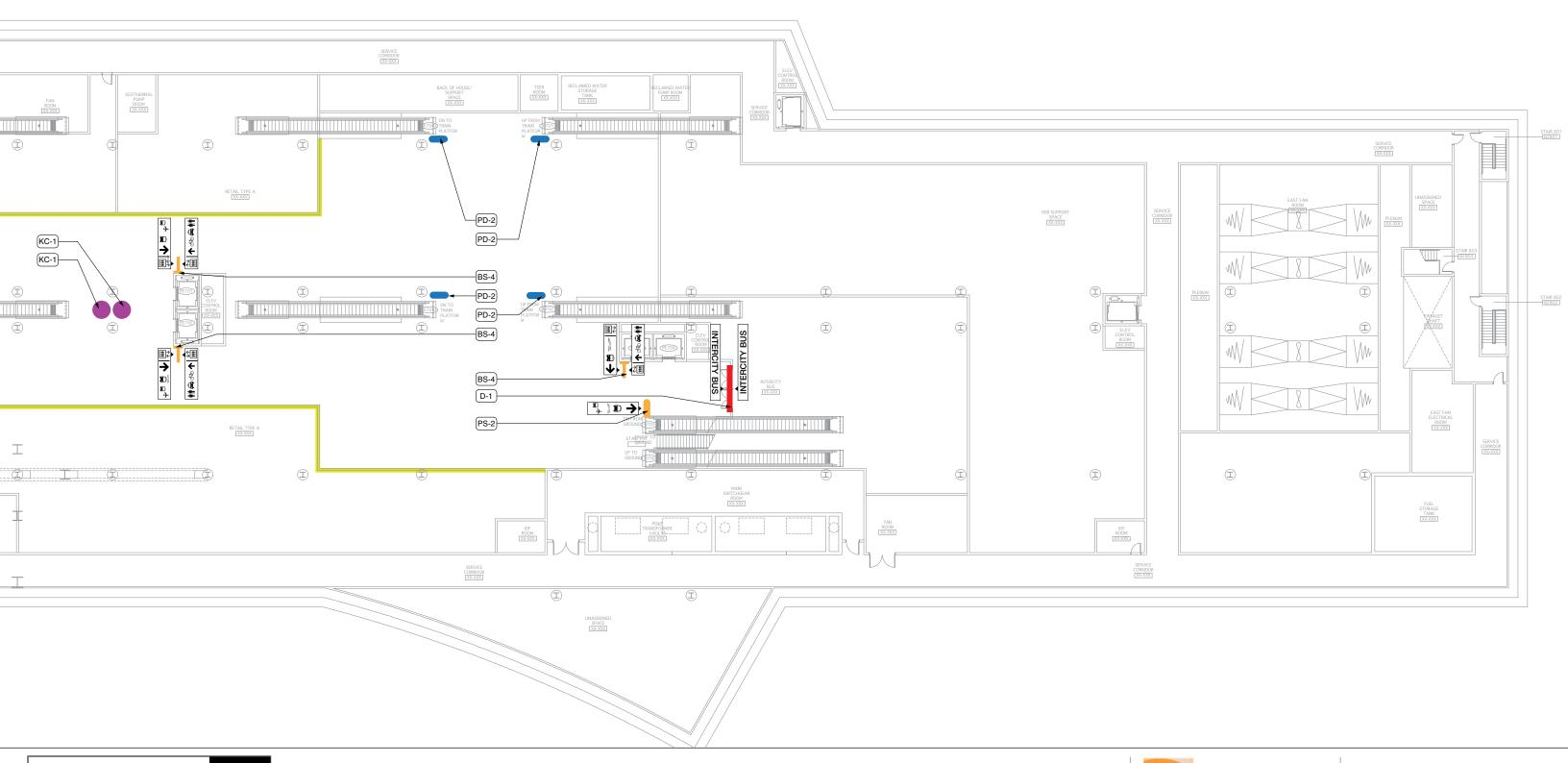




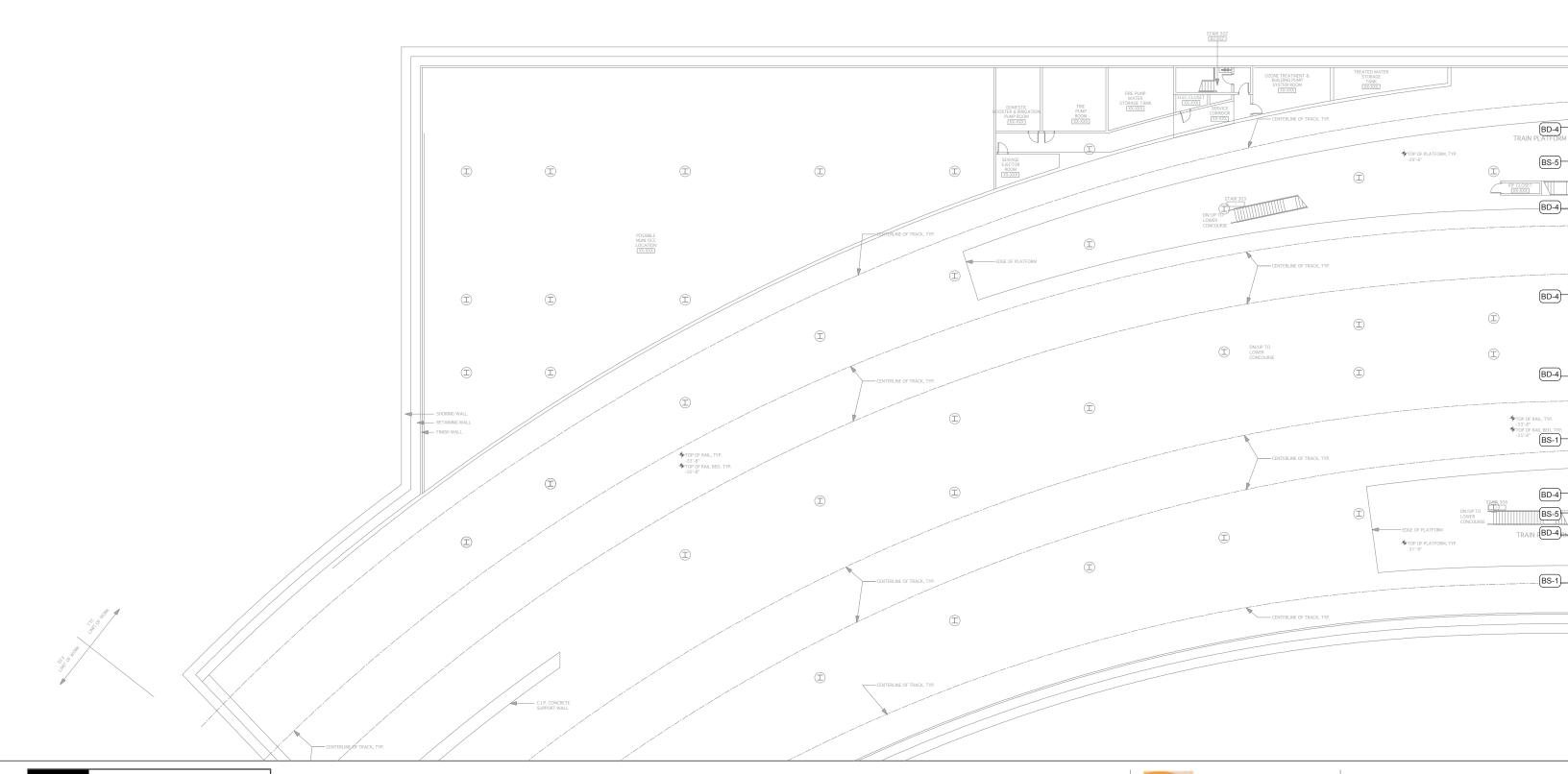




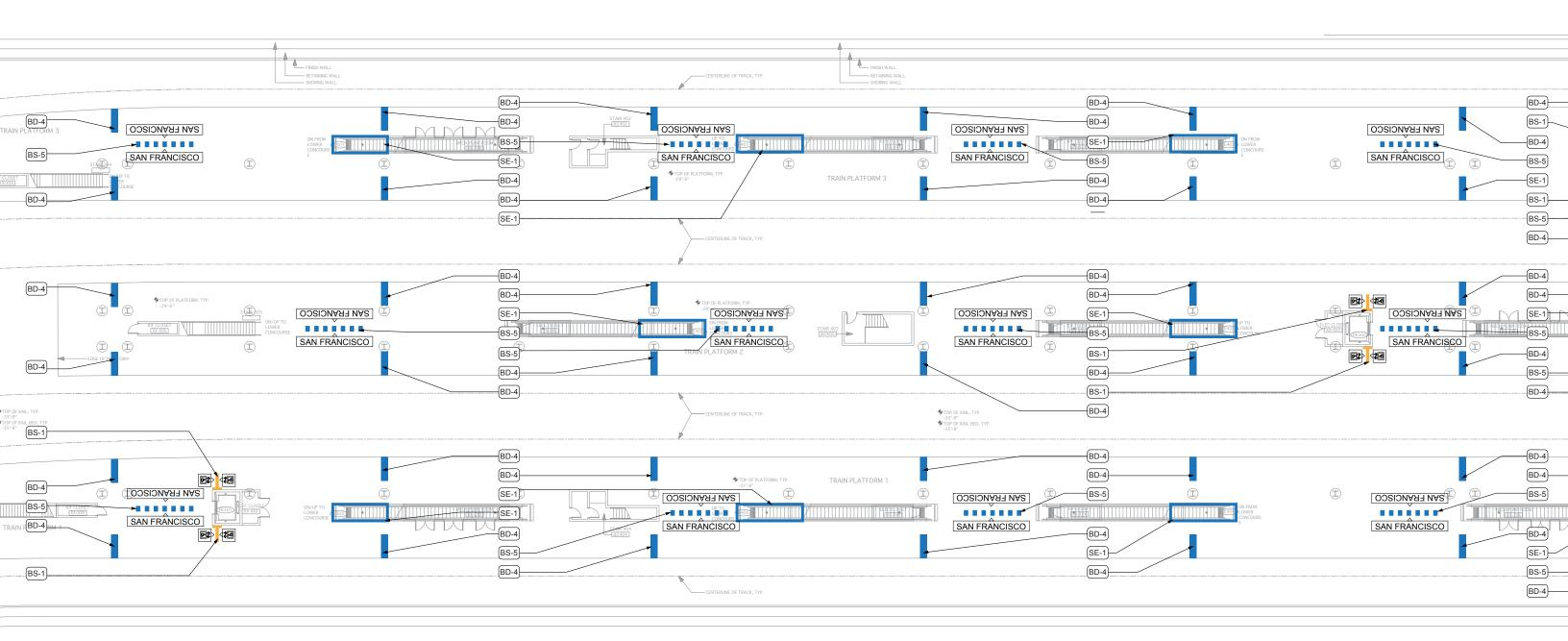




B2 Platform



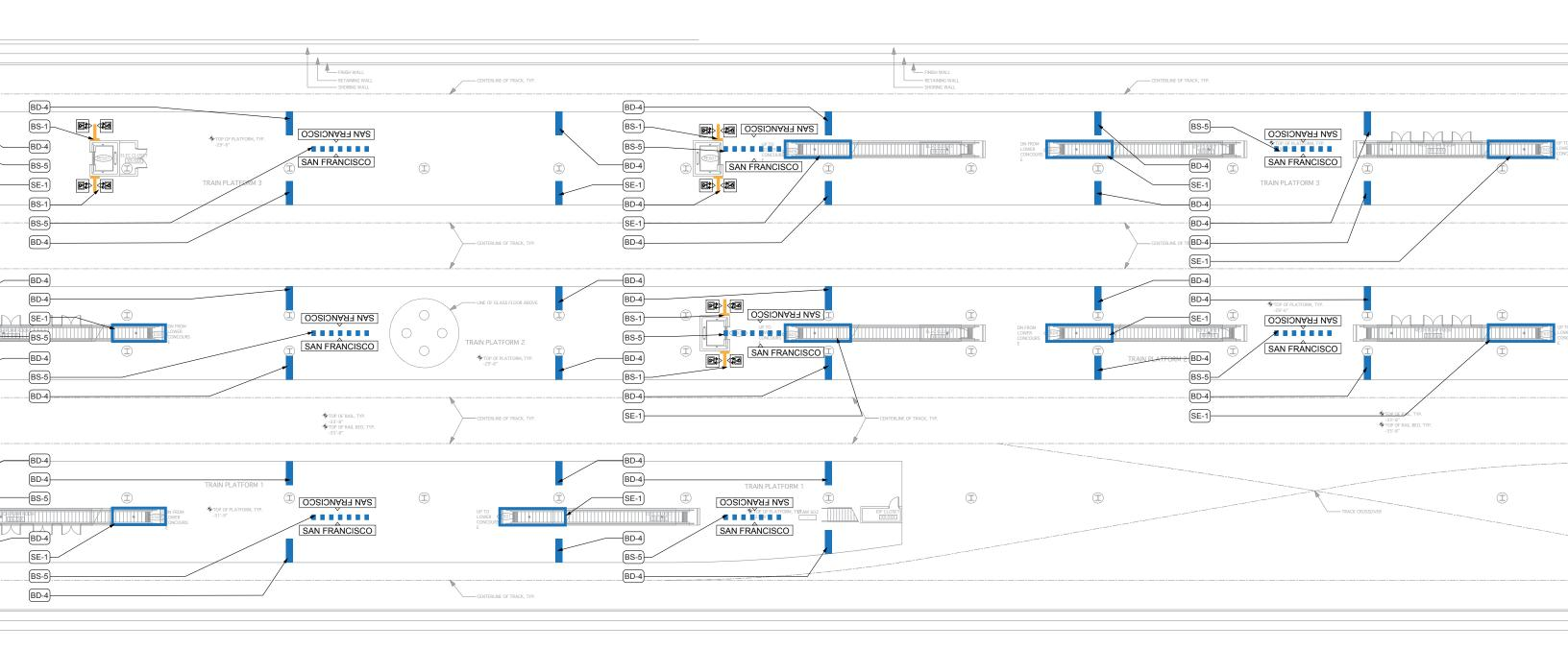
B2 Platform





0

B2 Platform



C

B2 Platform

