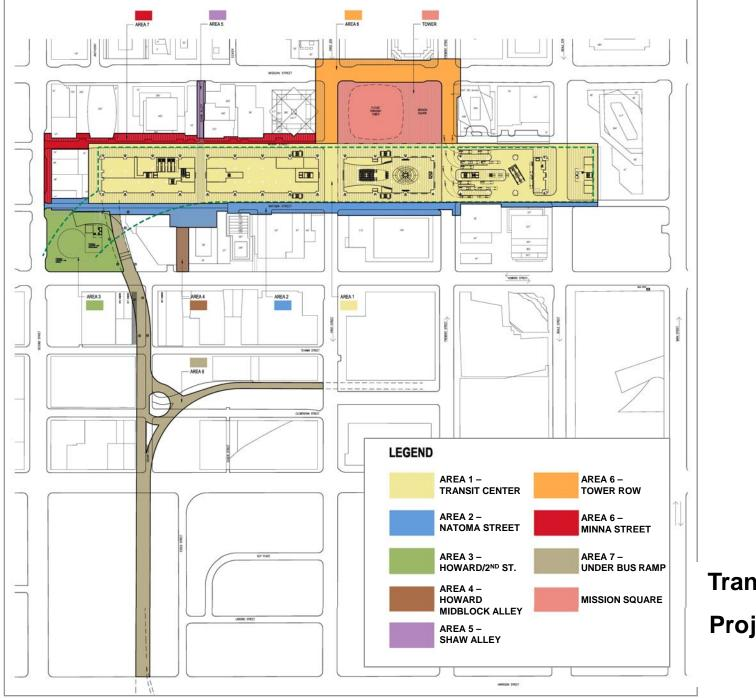


Transbay Landscape District Plan

(as of November 2008)





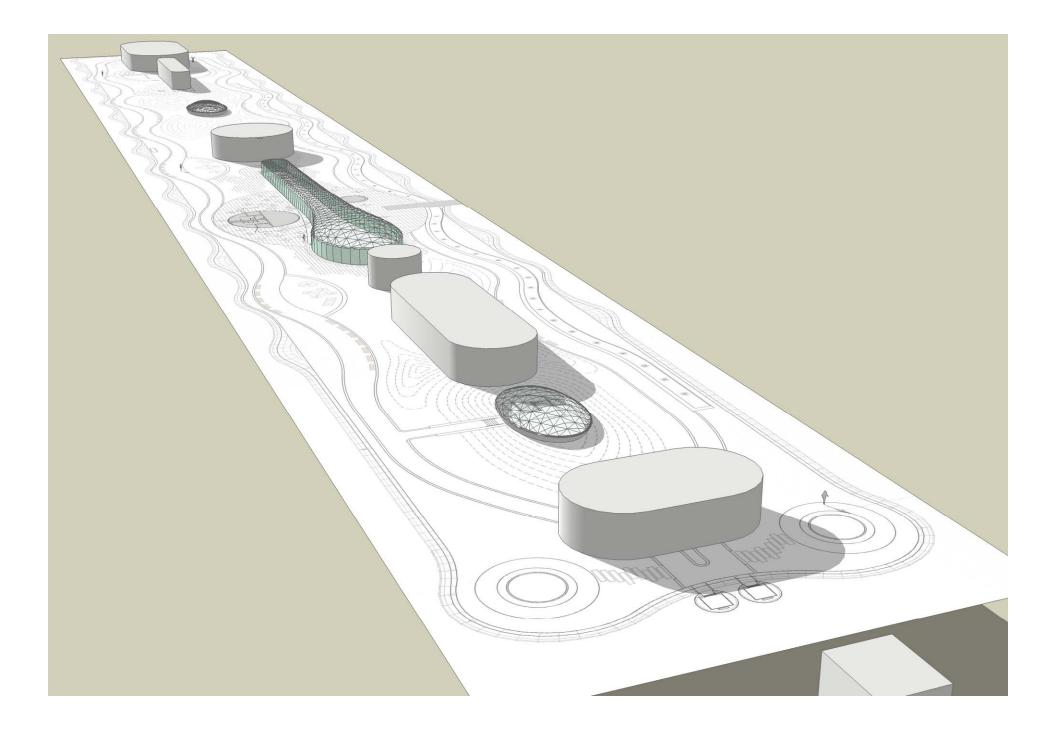


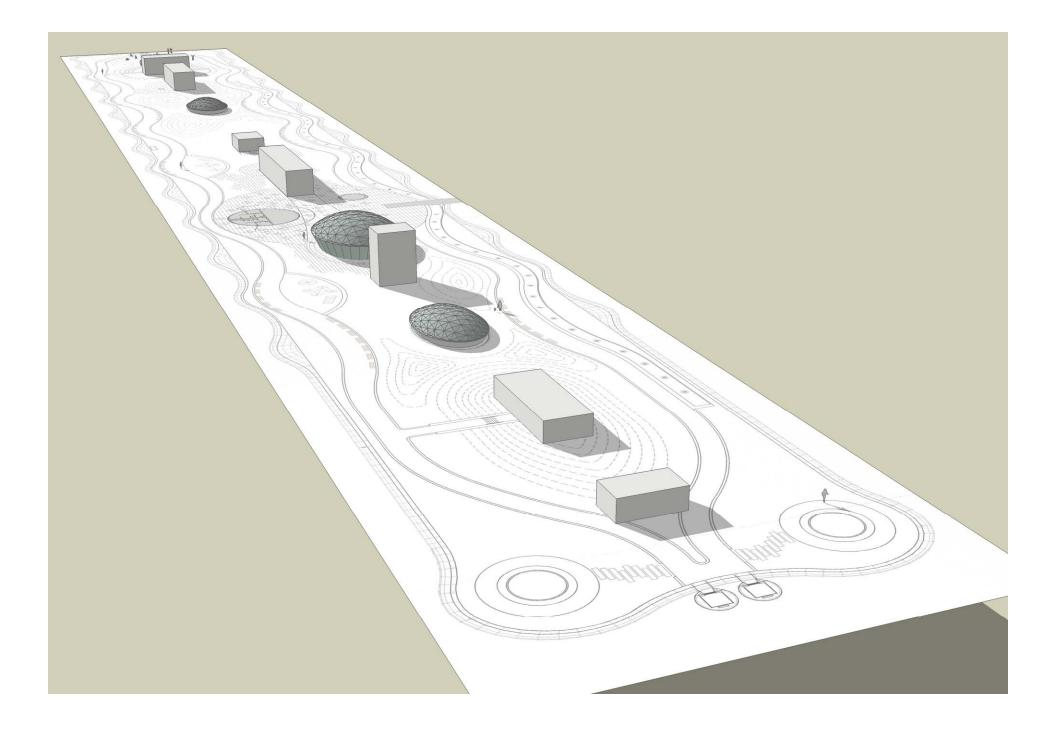
Transbay District Project Breakout Diagram

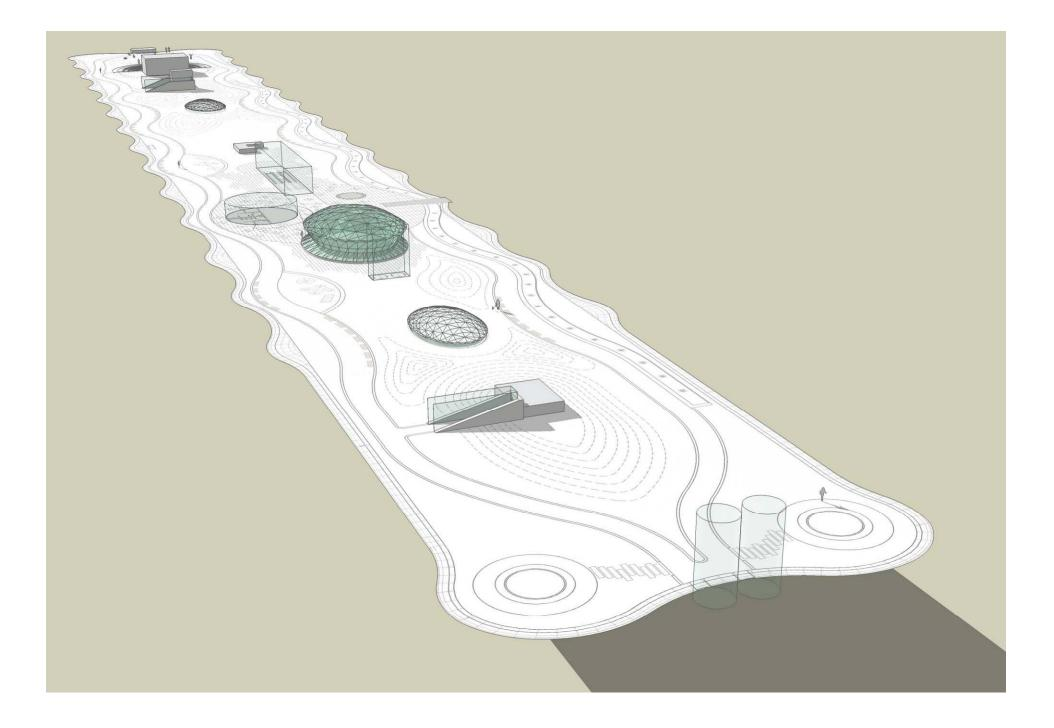


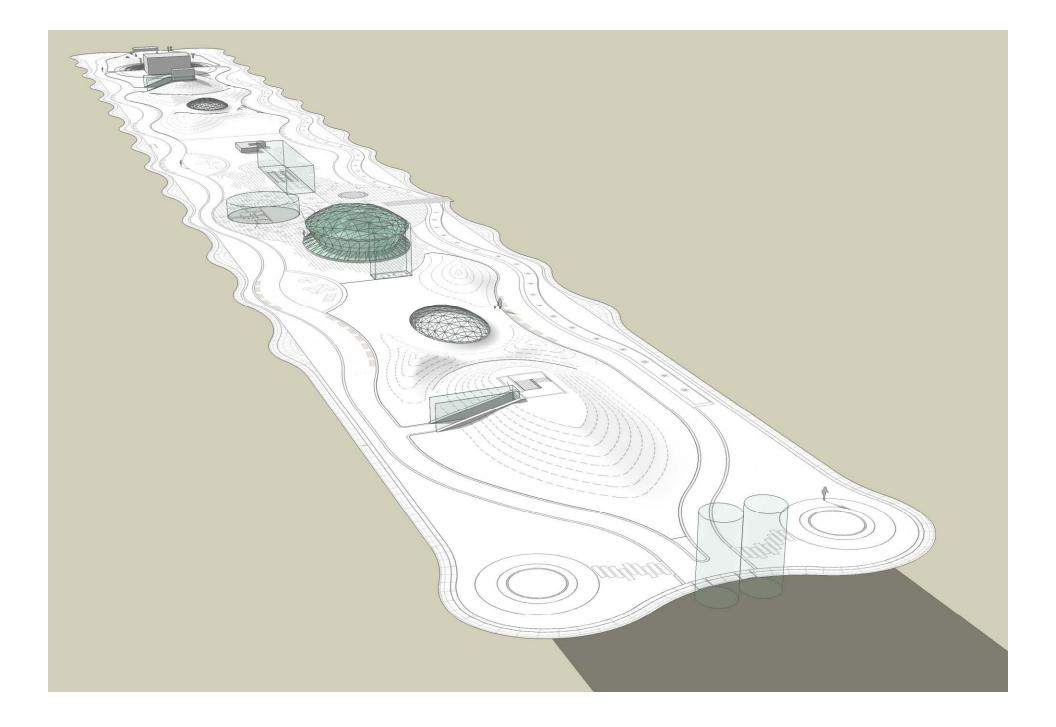


ROOF PARK EVOLUTION Site Changes – Architectural adjustments

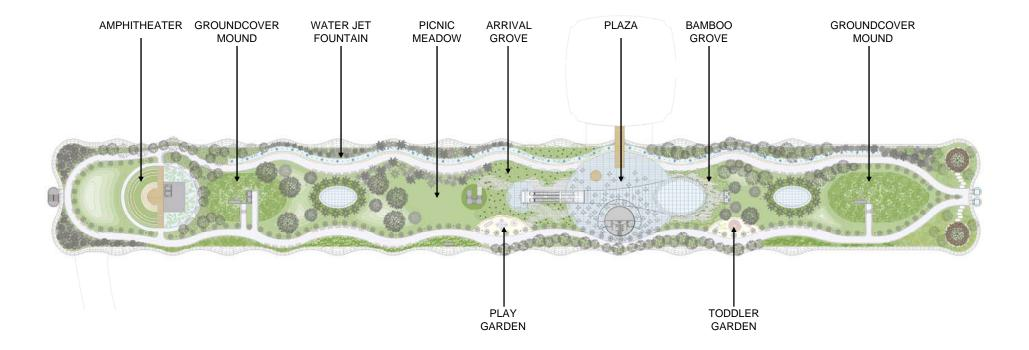


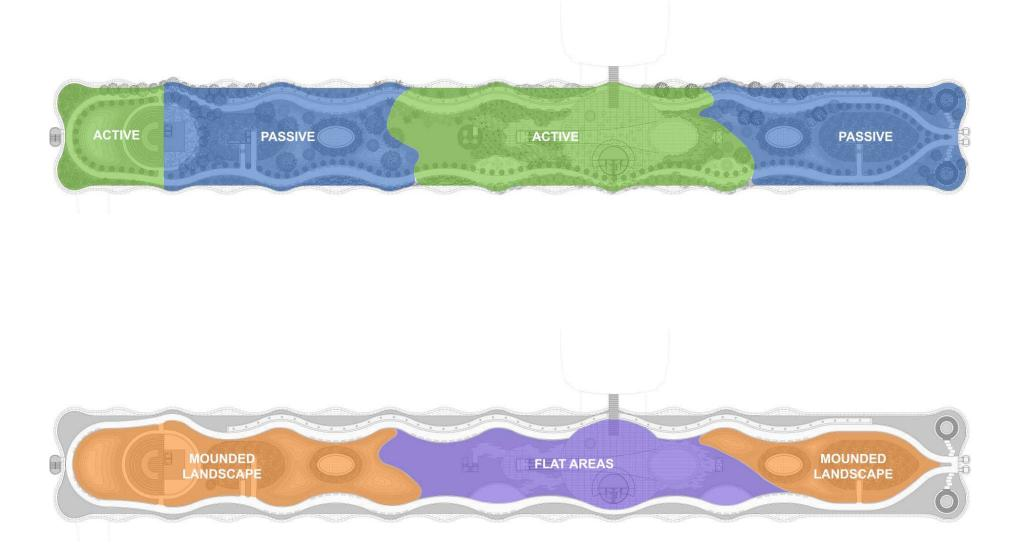


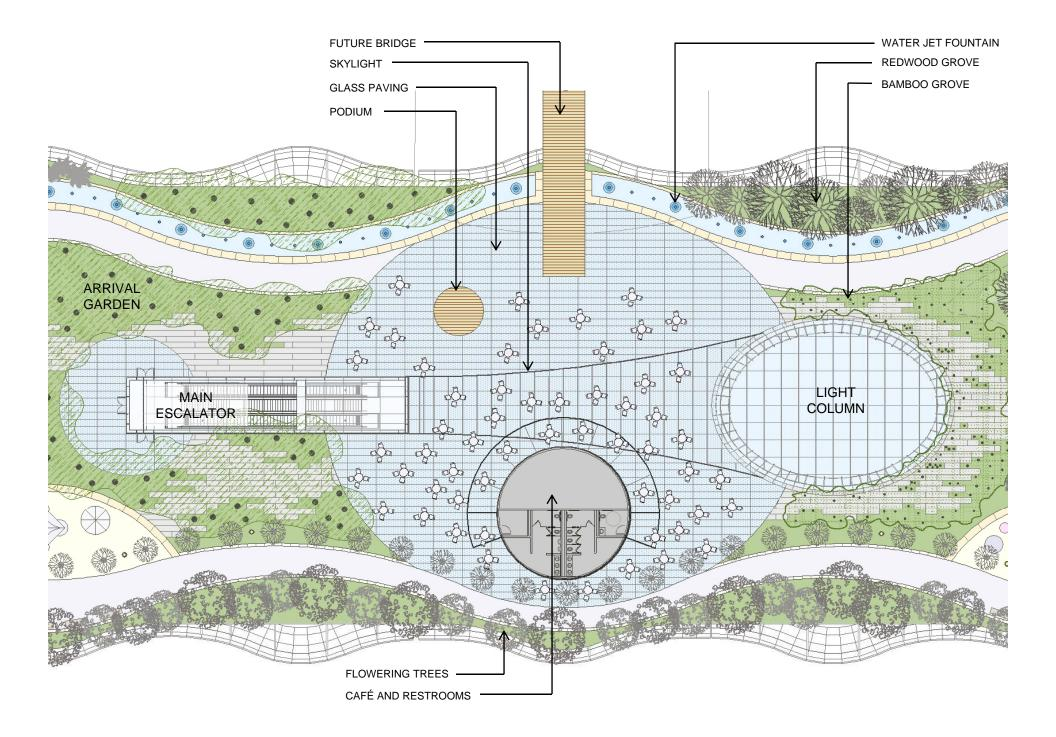














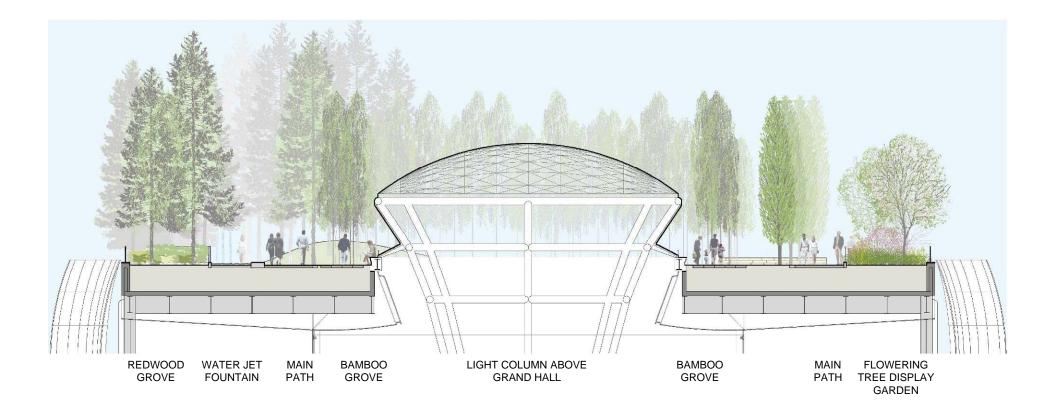
LIGHT COLUMN ABOVE GRAND HALL CAFÉ AND RESTROOMS

MAIN ESCALATOR

PLAZA SECTION LOOKING SOUTH




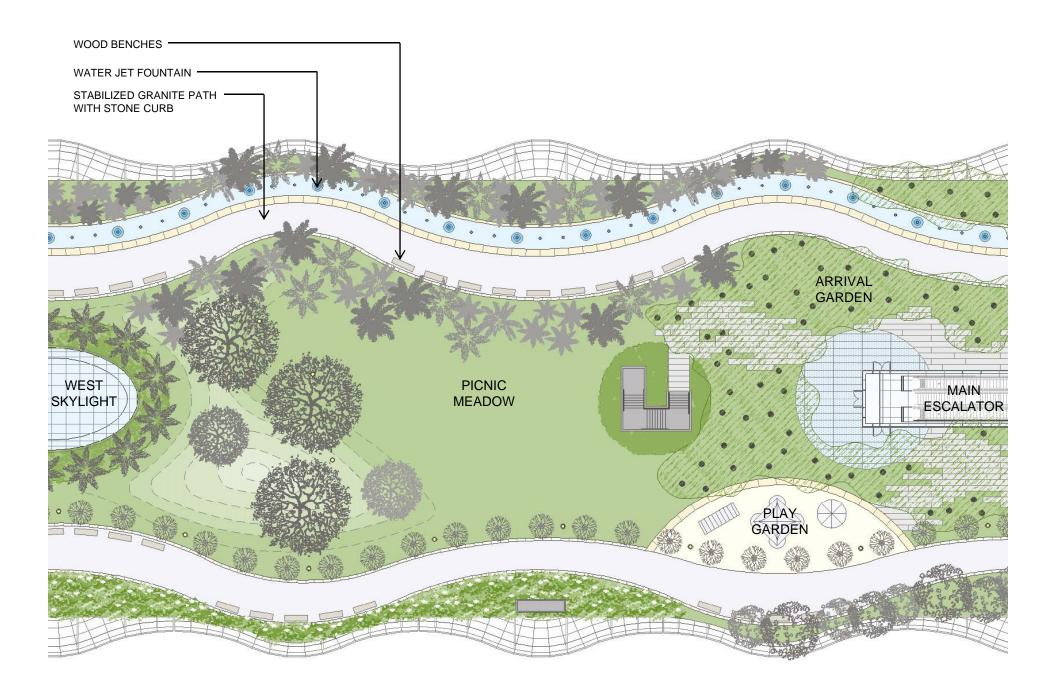





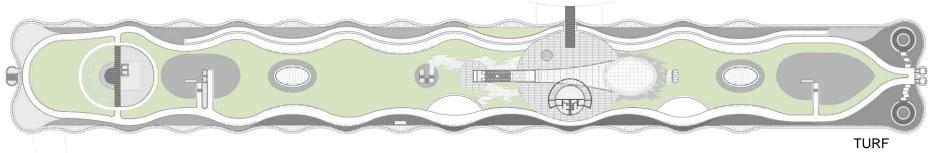


JET FOUNTAIN AND COLONNADE OF TREES BORDER THE PLAZA AND RUN THE LENGTH OF THE PARK












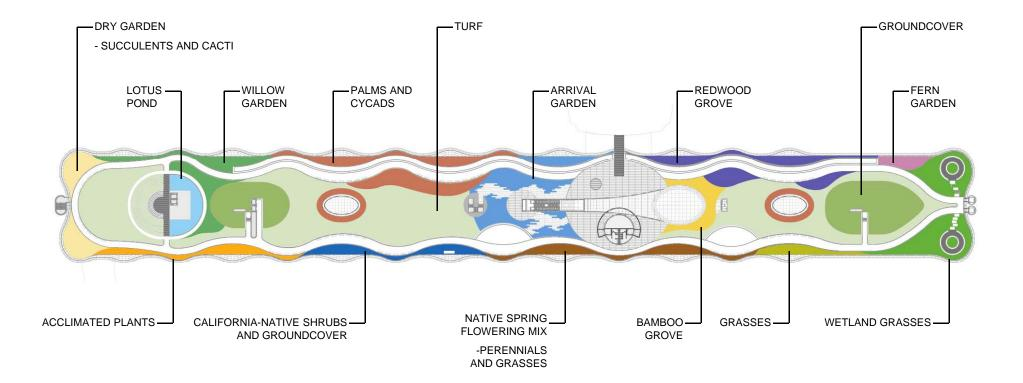
PICNIC MEADOW












TRANSBAY TRANSIT CENTER I SCHEMATIC DESIGN


ROOFPARK PLANT COMMUNITIES DIAGRAM

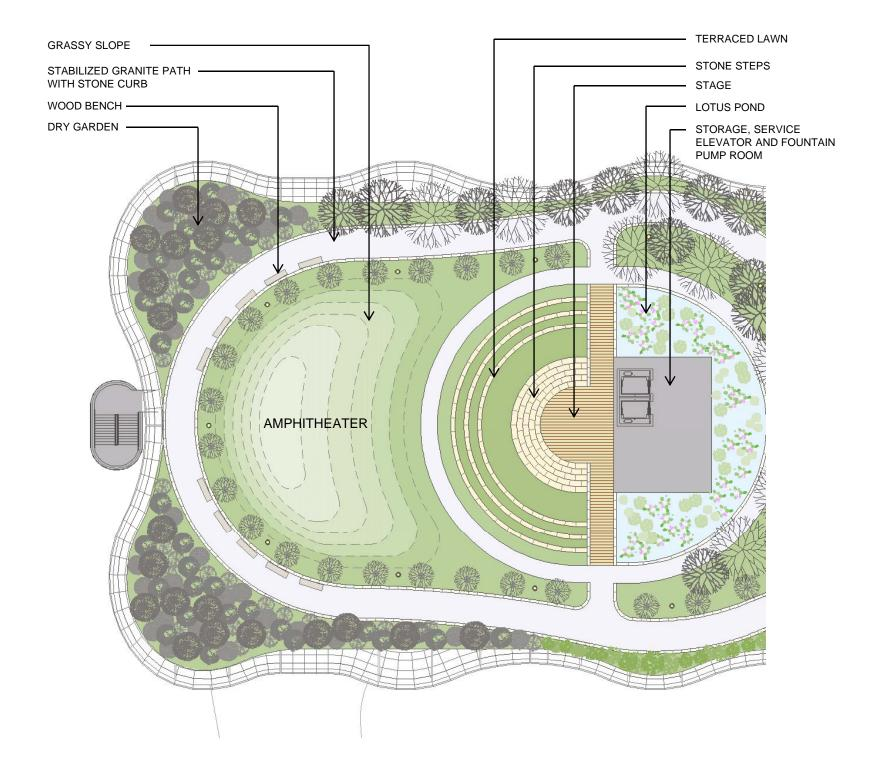
PELLI CLARKE PELLI ARCHITECTS I PWP LANDSCAPE ARCHITECTURE



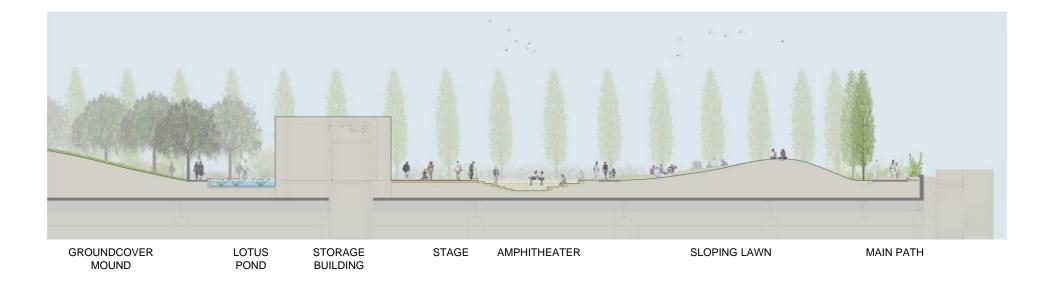









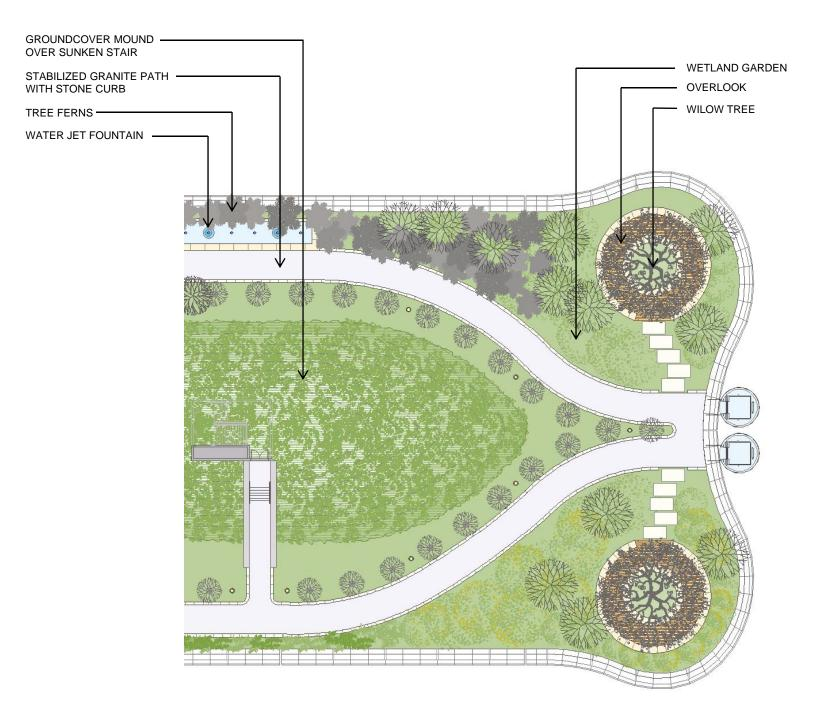


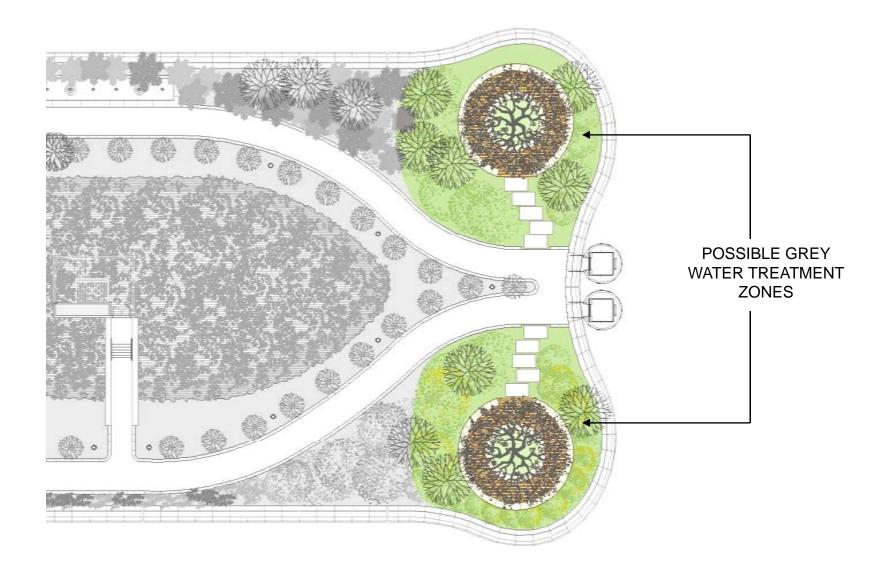


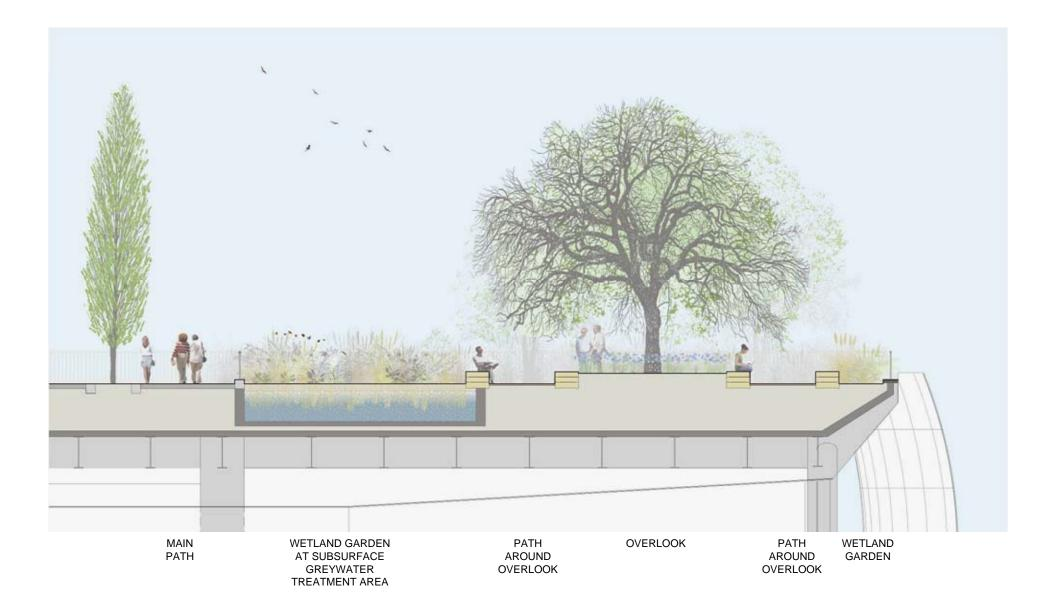


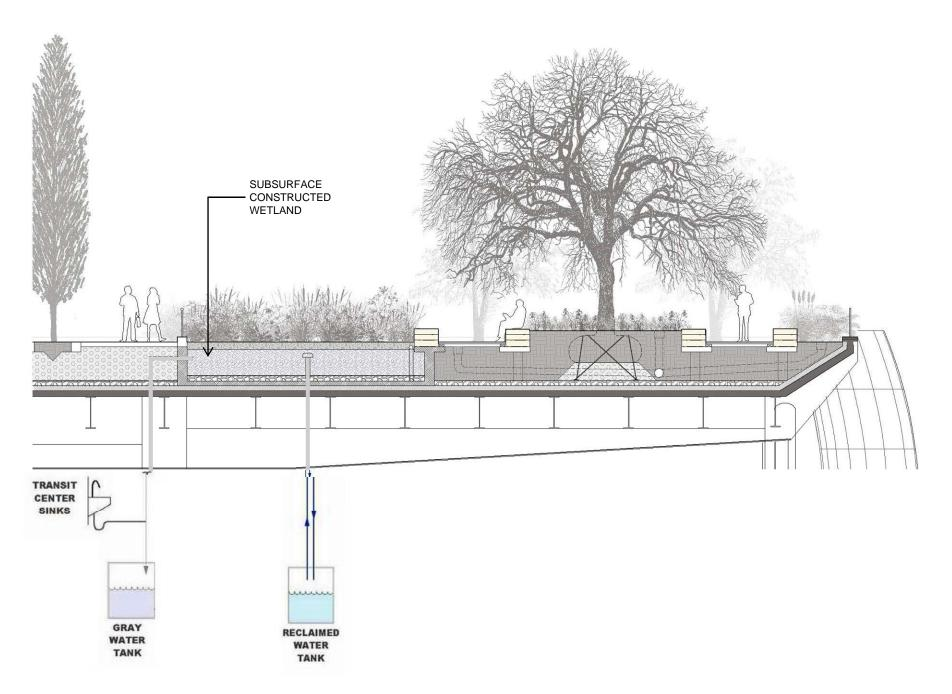


WETLAND




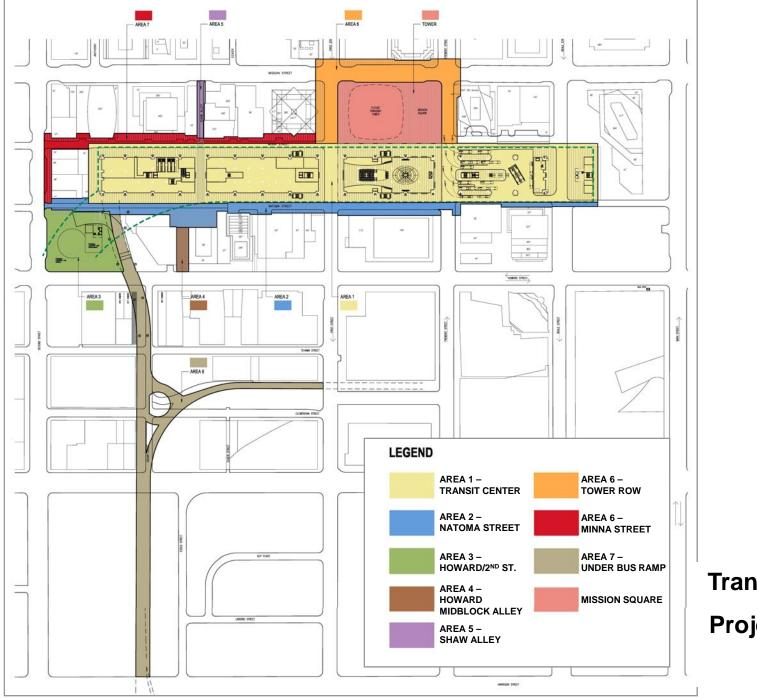




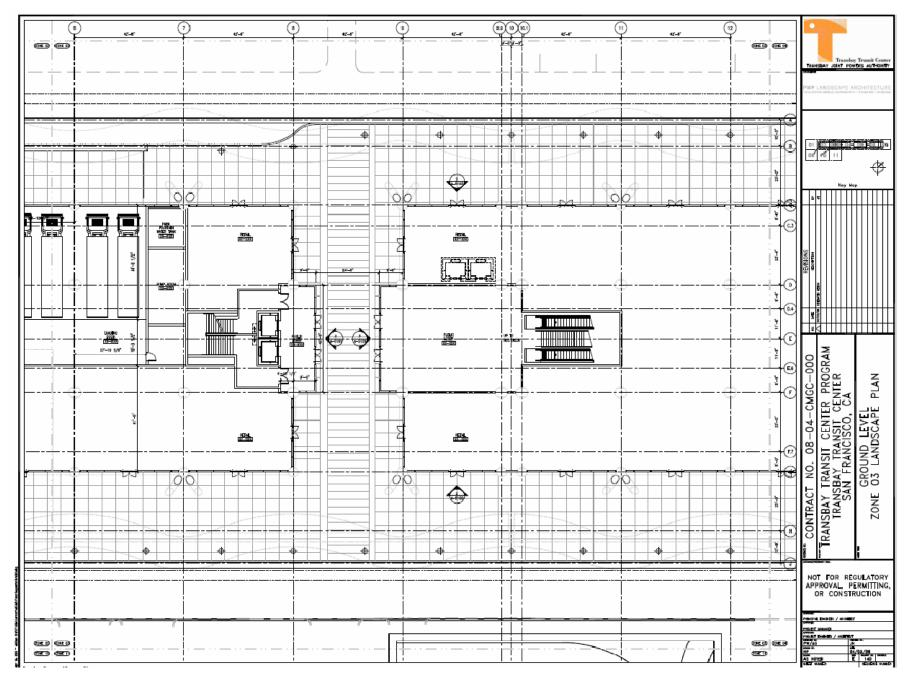








Transbay District Project Breakout Diagram



BASIC GROUNDPLANE TREATMENT - SCORED CONCRETE WITH PEDESTRIAN LIGHTING